AGENDA COUNTY COUNCIL OF BEAUFORT COUNTY

Monday, January 25, 2010 4:00 p.m.

Council Chambers, Administration Building

Citizens may participate in the public comment periods and public hearings from a telecast site at the Hilton Head Island Branch Library.

4:00 p.m. 1. CALL TO ORDER

- 2. PLEDGE OF ALLEGIANCE
- 3. INVOCATION
- 4. REVIEW OF MINUTES January 11, 2009
- 5. PUBLIC COMMENT
- 6. COUNTY ADMINISTRATOR'S REPORT

Mr. Gary Kubic, County Administrator

- Two-Week Progress Report
- Update / TCL Activities to Include Ongoing and Planned Projects
 Dr. Tom Leitzel, President, Technical College of the Lowcountry
- Summary / Beaufort Transportation Advisory Group Meeting

7. DEPUTY COUNTY ADMINISTRATOR'S REPORT

Mr. Bryan Hill, Deputy County Administrator

- Two-week Progress Report
- Construction Project Updates:

One Cent Sales Tax Referendum Projects:

New Bridge over Beaufort River / US 21 / SC 802 Construction Project SC Highway 802 Roadway Construction Project

• One Cent Sales Tax Monthly Report / Handout

Agenda January 25, 2010 Page 2

8. RESOLUTION ADOPTING THE BEAUFORT TRANSPORTATION ADVISORY GROUP RECOMMENDATIONS

CONSENT AGENDA Items 9 through 13

- 9. REPAYMENT / \$240,000 HILTON HEAD ISLAND AIRPORT ADVANCE TO LADY'S ISLAND AIRPORT (OCCURRED AROUND 1999)
 - Finance Committee discussion and recommendation of approval January 19, 2010 / Vote 7:0
- 10. RESOLUTION ADOPTING THE FEE SCHEDULE FOR PARKS AND LEISURE SERVICES DEPARTMENT
 - Community Services Committee discussion and recommendation of approval January 19, 2010 / Vote 7:0
- 11. BEAUFORT COUNTY ZONING MAP AMENDMENT/REZONING REQUEST FOR THREE (3) LADY'S ISLAND PROPERTIES TOTALING 0.917 ACRE AT THE INTERSECTION OF SAM'S POINT ROAD AND MAYFAIR COURT: R201-015-517 AND R201-015-518 FROM PROFESSIONAL OFFICE DISTRICT/POD TO VILLAGE CENTER/VC, AND R201-105-519 FROM LADY'S ISLAND COMMUNITY PRESERVATION/LICP TO VILLAGE CENTER/VC
 - Consideration of second reading approval January 25, 2010
 - Announcement of public hearing February 8, 2010, beginning at 6:00 p.m. in Council Chambers of the Administration Building, 100 Ribaut Road, Beaufort
 - First reading approval January 11, 2010 / Vote 11:0
 - Natural Resources Committee discussion and recommendation to approve November 30, 2009 / Vote 5:0
 - Council consideration of first reading approval October 12, 2009 / Tie vote 5:5
 - Natural Resources Committee discussion and recommendation to deny October 5, 2009 / Vote 3:2
- 12. TEXT **AMENDMENTS** TO THE **BEAUFORT** COUNTY **ZONING** AND DEVELOPMENT STANDARDS ORDINANCE (ZDSO) THAT REPLACES ALL THE COMMUNITY **OPTIONS** WITH Α TRADITIONAL NEIGHBORHOOD DEVELOPMENT OPTION: ARTICLE V, DIVISION 1, TABLE 106-1098 USE TABLE; ARTICLE VI, DIVISION 2, TABLE 106-1526 OPEN SPACE AND DENSITY STANDARDS; ARTICLE VI, DIVISION 3, TABLE 106-1556 LOT AND BUILDING STANDARDS; ARTICLE VI, DIVISION 4, TABLE 106-1617 BUFFERYARD AND LANDSCAPING STANDARDS; ARTICLE XI, DIVISIONS 1 AND 2
 - Consideration of second reading approval January 25, 2010

Agenda January 25, 2010 Page 3

- Announcement of public hearing February 22, 2010, beginning at 6:00 p.m. in Council Chambers of the Administration Building, 100 Ribaut Road, Beaufort
- First reading approval January 11, 2010 / Vote 6:5
- Natural Resources Committee discussion and recommendation to approve January 4, 2010 / Vote 5:0
- 13. AUTHORIZING THE ISSUANCE AND SALE OF GENERAL OBLIGATION BONDS, IN ONE OR MORE SERIES, WITH APPROPRIATE SERIES DESIGNATIONS, OF BEAUFORT COUNTY, SOUTH CAROLINA, IN THE PRINCIPAL AMOUNT OF NOT EXCEEDING \$48,755,000; AUTHORIZING THE BONDS TO BE ISSUED AS TAX-EXEMPT BONDS OR TAXABLE BUILD AMERICA BONDS; FIXING THE FORM AND DETAILS OF THE BONDS; AUTHORIZING THE COUNTY ADMINISTRATOR OR HIS LAWFULLY AUTHORIZED DESIGNEE TO DETERMINE CERTAIN MATTERS RELATING TO THE BONDS; PROVIDING FOR THE PAYMENT OF THE BONDS AND THE DISPOSITION OF THE PROCEEDS THEREOF; AND OTHER MATTERS RELATING THERETO
 - Consideration of second reading approval January 25, 2010
 - Finance Committee discussion and recommendation to approve January 19, 2010 / Vote 11:0
 - Announcement of public hearing February 8, 2010, beginning at 6:00 p.m. in Council Chambers of the Administration Building, 100 Ribaut Road, Beaufort
 - First reading, by title only, approval January 11, 2010 / Vote 11:0

13. COMMITTEE REPORTS

14. PUBLIC COMMENT

15. EXECUTIVE SESSION

- Receipt of legal advice relating to pending and potential claims covered by the attorneyclient privilege
- Negotiations incident to proposed contractual arrangements and proposed purchase of property

16. ADJOURNMENT

2010 Annual Planning Meeting

Thursday, February 18, 2010
Friday, February 19, 2010
Saturday, February 20, 2010
Conference Room
Beaufort/Jasper Water and Sewer Authority
6 Snake Road, Okatie

Cable Casting of County Council Meetings The County Channel										
Charter Cable	CH 20									
Comcast	CH 2									
Hargray Cable	CH 252									
Hargray Video on Demand	600									
Time Warner Hilton Head Cable	CH 66									
Time Warner Sun City Cable CH 63										

County TV Rebroadcast											
Wednesday	11:00 p.m.										
Friday	9:00 a.m.										
Saturday	12:00 p.m.										
Sunday	6:30 a.m.										

AN ORDINANCE OF THE COUNTY OF BEAUFORT, SOUTH CAROLINA, TO AMEND THE BEAUFORT COUNTY ZONING AND DEVELOPMENT STANDARDS ORDINANCE,

Where	as, Standards	that are	underscored	shall	be added	text and	d Standards	lined-th	rough
shall be delete	d text.								_

shall be deleted text.	
Adopted this day of	, 2010.
	COUNTY COUNCIL OF BEAUFORT COUNTY
	BY: Wm. Weston J. Newton, Chairman
APPROVED AS TO FORM:	wm. weston J. Newton, Chairman
Ladson F. Howell, Staff Attorney	
ATTEST:	
Suzanne M. Rainey, Clerk to Council	
First Reading: January 11, 2010 Second Reading:	
Public Hearing: Third and Final Reading:	
(Amending 99/12)	

ARTICLE XI. COMMUNITY USE AND NONRESIDENTIAL DESIGN

DIVISION 1. GENERALLY

Sec. 106-2346. Purpose.

- (a) This article addresses the design standards to be applied to Traditional Neighborhoods Developments, Planned and Multi-Family Communities, Manufactured Home Ceommunities, and nonresidential developments, and Planned Unit Developments. It also provides regulations to ensure the quality of development and prevent monotony. These emmunity development options require special design controls if they are to be successful. In traditional communities and neighborhoods around the nation, as well as in the county, buildings were built incrementally in small numbers so blocks developed over an extended period. The result is a great diversity in scale, style, and detail.
- (b) All nonexempt development occurring along or requiring access from the following county highways: U.S. 278, S.C. 170, S.C. 46, S-163, <u>Bluffton Parkway</u>, <u>Buckwalter Parkway</u>, U.S. 21, U.S. 17, S.C. 802, S.C. 280, <u>S.C. 21</u>, and S.C. 116, shall require approval from the appropriate corridor review board, before consideration by the DRT. Refer to subdivision VI of division 2 of article II of this chapter and division 5 of article III of this chapter for additional guidelines and procedures for these reviews.

Secs. 106-2347--106-2375. Reserved.

DIVISION 2. COMMUNITY USE DESIGN AND STANDARDS TRADITIONAL NEIGHBORHOOD DEVELOPMENTS [Note: Division 2 is replaced in its entirety]

Sec. 106-2376. Purpose

The purpose of the Traditional Neighborhood Development option is to support the development of human scale, walkable communities where residences, business and commercial uses are within walking distance of one another. These can range from moderate infill or redevelopment projects located in already-developed areas and relying on adjacent land uses, to larger new towns complete within their own village centers and hundreds of acres of mixed housing types. Buildings within these communities can vary as well, from neighborhoods consisting primarily of single-family attached and detached dwellings, to mixed use centers, complete with integrated retail, civic, office and residential uses, including live-work units, and housing units located on top of shops.

The various uses are connected and unified by a network of streets providing a pedestrian and bicycle-friendly environment. Within this street network on-street parking is provided as a traffic-calming and pedestrian-safety device, while street trees and sidewalks create a pleasant and safe walking environment. The pedestrian-oriented nature of the district is reinforced by human-scaled buildings that relate to the street, provide safe pedestrian access, and create a distinct district identity. In addition, the master planned nature of this district allows building

setbacks to be reduced from conventional standards as part of a carefully programmed and cohesive design.

This district also supports the preservation of environmentally and historically sensitive or significant sites and the incorporation of a variety of open space, civic space, and recreational amenities into new development. Traditional neighborhood developments require specific design controls if they are to be successful. In traditional neighborhoods around the nation, as well as in the county, buildings were built incrementally in small numbers so blocks developed over an extended period. The result is a great diversity in scale, style, and detail.

Sec. 106-2377. Definitions

- (a) Bungalow Court. Bungalow courts consist of between 6 and 10 single story or 1-½ story differentiated semi-detached units grouped around a shared pedestrian courtyard. The courtyard must be entered from the street through some form of gateway and be of sufficient size to create a hierarchical transition from the public street to the semi-private courtyard, and then to the individual bungalow.
- (b) Community Garden. Green spaces that are communally cultivated and tended for the purpose of providing produce, a gardening experience, and/or education to residents of the surrounding community. A community garden may be divided into individual plots or tended in a communal fashion.
- (c) *Green Finger*. Reserve areas along a natural feature such as a stream, vegetation, or topographic feature that extend into developed residential and commercial areas of the traditional neighborhood development.
- (d) Live/Work Unit. An attached building type with a small home business on the ground floor that is owned and operated by the resident of the residential unit above.
- (e) *Pedestrian Shed*. The pedestrian shed is the area that is within a 5 minute walk of an activity center such as a park, civic building or commercial center. A five minute walk or ¼ mile represents the distance most people are willing to walk to get to the center.
- (f) *Town Cottage*. A Town Cottage is an urban detached single-family dwelling on a small lot that is potentially shared by one or more ancillary buildings. Because of the urban condition, there are no minimum front or side setbacks. Garages and/or surface parking shall be provided in the rear yard or ground level and accessed from an alley if possible. Town Cottages are only permitted in the Neighborhood Center.
- (g) Workforce Housing Units. A workforce housing unit is any housing unit that is affordable to individuals and families with an income ranging from 65% to 120% of Beaufort County's median income as produced annually by the US Department of Housing and Urban Development (HUD). In order to be affordable, the annual cost of all housing expenses including, but not limited to, mortgage payments, rent, property tax, mortgage insurance, housing insurance (including flood insurance), essential utilities (gas and electric), regime fees, and property owners association fees cannot exceed 35% of the gross annual income of the occupant.

Sec. 106-2378. General Requirements

- (a) Minimum Site Area. Traditional Neighborhood Developments that are zoned Suburban must have a minimum site area of 40 acres, while those that are zoned Urban must have a minimum site area of 20 acres.
- (b) Location Requirements. Traditional Neighborhood Developments shall meet at least one of the following locational standards:
 - (1) The site must have direct access to an existing arterial or major collector roadway.
 - (2) The site must be within ¼ mile of public park or school.
- (c) Mix of Neighborhood Zones. Traditional Neighborhood Developments are required to have a minimum of two of the following three Neighborhood Zones Neighborhood Center, Neighborhood General, and Neighborhood Edge.
- (d) *Pedestrian Shed*. Where environmental conditions, site size and shape permits, all structures should be situated within ¼ miles of an activity center such as a park, civic building or commercial center.
- (e) Mix of Land Uses and Lot Sizes. There shall be a variety of housing types in the overall development: single-family detached of various sizes; single-family attached; and multifamily dwellings. While multifamily is permitted, the majority of multifamily units are expected to occur in mixed-use structures or in multifamily housing structures designed to appear to be large, single-family structures.
- (f) Diversity of Housing Choices. Traditional Neighborhood Developments are required to provide a diversity of housing options and prices to encourage a mix of incomes among its residents.
 - (1) Workforce Housing Units. A minimum of 10% of the dwelling units in a Traditional Neighborhood Development shall be workforce housing units in accordance with Section 106-2382.
 - (2) Accessory Dwelling Units. Accessory dwelling units are permitted in accordance with Section 106-1188 with the exception that there are no restrictions on the percentage of principle dwelling units that can have accessory dwelling units.
- (g) Interconnected Street Network. Where environmental conditions, site size and shape permits, the site should be developed using an interconnected network of streets with public access that form appropriate size blocks that are no longer than 600' between any two intersections.
- (h) *Public Access to All Streets*. All streets shall have no gates or any other fixture that prevents general public access to the streets.

- (i) Direct Frontage on Arterials and Major Collectors. Where it is deemed essential to the successful development of the community, the DRT may approve frontage on an existing arterial or major collector. However, no typical strip commercial uses will be permitted and development shall adhere to the requirements established in this section and the design guidelines that are adopted with the final approval of the Traditional Neighborhood Development.
- (j) Conceptual Plan Submission. The Conceptual Plan submission shall include the following:
 - (1) A regulating plan consisting of one or more maps showing the following, in compliance with the standards described in this article:
 - a. Location of Neighborhood Zones (Edge, General, Center, and Preserve)
 - b. Mix of uses
 - c. Location, types and sizes of open spaces
 - d. Thoroughfare Network including location of sidewalks and pathways.
 - (2) Preliminary design guidelines that assure a cohesiveness of the vernacular and style typical of the Lowcountry (final design guidelines are submitted with the final plan submission).

Sec. 106-2379. Neighborhood Zones

Each Traditional Neighborhood Development may consist of the following Neighborhood Zones: Neighborhood Center, Neighborhood General, Neighborhood Edge; and Neighborhood Reserve.

- (a) Neighborhood Center. This is a social, mixed-use hub within walking distance of the surrounding neighborhood general and edge zones. Housing is in more dense rearyard and sideyard buildings, often combining upper floor residential with ground floor commercial. All buildings are served by alleys. Thoroughfares typically are streets and avenues with parallel parking on both sides. Open Space is organized into parks and squares. Traditional Neighborhood Developments are required to limit commercial development to the Neighborhood Center. Such areas shall be designated in the concept plan. The county may require phasing of the development to ensure the commercial area is produced. The following shall govern commercial development:
 - (1) Commercial uses in the neighborhood center shall be limited to the uses in the Urban Zoning District in Table 106-1098 of this chapter of the ZDSO.
 - (2) The build-to setback for commercial buildings shall be from zero to 8 feet. The build-to line shall be specifically approved in the concept plan for the design and landscaping of the community center area.
 - (3) Drive-in uses are prohibited, except where they are accessed via a rear alley.

- (4) The total area of commercial uses in the neighborhood center area shall be in proportion to accepted planning standards, allowing for excellence in project design.
- (5) The vehicular access to units shall be via alleys. This permits the rather narrow building fronts to be free from driveways and garage doors.
- (b) Neighborhood General. This is the most widespread urban fabric, with a mixture of housing types and limited non-residential uses. Housing is typically in rearyard, sideyard, and all yard buildings, with accessory structures at the rear. The thoroughfares are streets or roads with or without curb, and parallel parking. Open space is organized into parks and playgrounds.
 - (1) Non-residential uses in the neighborhood general shall be limited to the following:
 - a. Home occupational use on the ground floor as long as the activity is that of the property owner and the property owner is in residence in the dwelling. Home occupational uses shall follow the standards set forth in this chapter.
 - b. Home business use in an accessory structure as set forth in this chapter.
 - c. Institutional uses, such as churches and schools.
 - (2) The vehicular access to units shall be via alleys.
- (c) Neighborhood Edge. This is a residential fabric with low to moderate density. Housing is exclusively in all yard or sideyard buildings. Non residential uses are limited to home occupational use and special recreational or civic uses, relating to adjacent forests or waterfront. Home occupational uses shall follow the same standards as the neighborhood general zone set forth in this section. The thoroughfares are roads with soft edges and no curbs. Periodic parking is accommodated on the roadside.
- (d) Neighborhood Reserve. The Neighborhood Reserve consists of all areas within the traditional neighborhood development that are set aside as passive open space including lands delineated to meet the protected resource requirements of Section 106-1782 and the bufferyard requirements in Section 106-1617. The neighborhood reserve shall be counted as part of the minimum open space required by table 106-1526.
 - (1) With the exception of green fingers and community gardens, the neighborhood reserve should be situated generally outside of the pedestrian sheds established in the traditional neighborhood development.
 - (2) To the greatest extent feasible, the neighborhood reserve should consist of a continuous network of contiguous open space, buffers and preserved lands within the traditional neighborhood development.
 - (3) Where there are natural features and preserved lands located on abutting properties to the traditional neighborhood development, the neighborhood reserve shall adjoin these features.

- (4) Agricultural uses, community farms and community gardens are permitted within the Neighborhood Reserve with the following restrictions.
 - a. Habitable structures, bed and breakfasts, other commercial structures and parking areas that are part of a community farmstead are not permitted within the neighborhood reserve. Community farmsteads shall be situated so that these structures are located in an adjoining Neighborhood Edge or Neighborhood General zone.
 - b. Agricultural structures such as barns, coops, storage sheds, and education facilities are permitted within the neighborhood reserve.
- (5) Uses and development standards within the neighborhood reserve shall meet the requirements of Article VII, Division 4.

Table 106-2379: Lot and Building Standards for Neighborhood Zones

Development Type	Lot Area	Lot Width	Street Yard	Side Yard	Building Spacing	Rear Yard	Maximum Height*	Maximum Side Load Garage Setback	Minimum Garage Rear Setback	Minimum Garage Side Setback	Range in % in Width along frontage	Minimum Front Porch Depth	Minimum Front Porch % of Façade	Minimum First Floor Height above Grade
							NEIGHBORI	IOOD CENTER	R					
Single Family														
Town Cottage	864	18	0/8 maximum	0	0	5	45		5		50%	8	20%	29 inches
Bungalow Court House	1500	30	6/24 maximum	3	6	5	45		5		50%-80%	8	30%	29 inches
Single Family Atta	ched			l					<u></u>		<u> </u>	· · · · · · · · · · · · · · · · · · ·		
Townhouse	864	18	0/8 maximum	0	0	5	45		5		50%	8/3 for balconies	20%	29 inches
Multi-Family										•				•
Duplex	4800	48	0/8 maximum	3	6	5	45		5		50%-80%	8/3 for balconies	30%	29 inches
Multiplex	4800	48	0/8 maximum	3	6	5	45		5		50%-80%	8/3 for balconies	30%	29 inches
Apartment	4800	48	0/8 maximum	3	6	5	45		5		50%-80%	8/3 for balconies	30%	29 inches
Commercial			<u></u>	l										
Live-Work	864	18	0/8 maximum	0	0	5	45		5		50%	8/3 for balconies	20%	0
Shopfront	864	18	0/8 maximum	0	0	5	45		5		50%	8/3 for balconies	20%	0
Institutional/ Civic			0/8 maximum	0	0	5	45				50%			0

^{*}Height is measured from grade to average height of the highest roof surface

Table 106-2379: Lot and Building Standards for Neighborhood Zones (continued)

Development Type	Lot Area	Lot Width	Street Yard	Side Yard	Building Spacing	Rear Yard	Maximum Height*	Maximum Side Load Garage Setback	Minimum Garage Rear Setback	Minimum Garage Side Sethack	Range in % in Width along frontage	Minimum Front Porch Depth	Minimum Front Porch % of Façade	Minimum First Floor Height above Grade
			-				NEIGHBORH	OOD GENERA	AL.					
Single Family									-					
Single Family Detached	4800	48	6/24 maximum	3/shall total 12	6	24	45		5	-	50%-80%	8	30%	29 inches
Bungalow Court House	1500	30	6/24 maximum	3	6	5	45		5		50%-80%	8	30%	29 inches
Multi-Family							<u> </u>		<u> </u>					· · · · · · · · · · · · · · · · · · ·
Duplex	4800	48	6/24 maximum	3/shall total 12	6	24	45		5		50%-80%	8	30%	29 inches
Commercial	.1.													
Institutional/ Civic			6/24 maximum	3			45							29 inches
Live-Work	864	18	0/8 maximum	0	0	5	45		5		50%	8/3 for balconics	20%	0
	<u>' </u>						NEIGHBOF	HOOD EDGE	<u> </u>		* 		<u> </u>	·
Single Family														
Single Family Detached	6000	60	18	12		24	45	24	5	3	40%	8	40%	36 inches
Commercial	·													
Institutional/ Civic			18	12			45				40%			

^{*}Height is measured from grade to average height of the highest roof surface

Figure 106-2379(a): Neighborhood Center Lot and Building Standards

	Neighborhoo	d Center
Town Cottage	S. C.	St. C.
Bungalow Court House	J. S. R. T. S. S. R. T. S.	
Attached Townhouse Commercial Shopfront • Commercial Live-Work	Oct. Control of the c	ow. to

Figure 106-2379(a): Neighborhood Center Lot and Building Standards (continued)

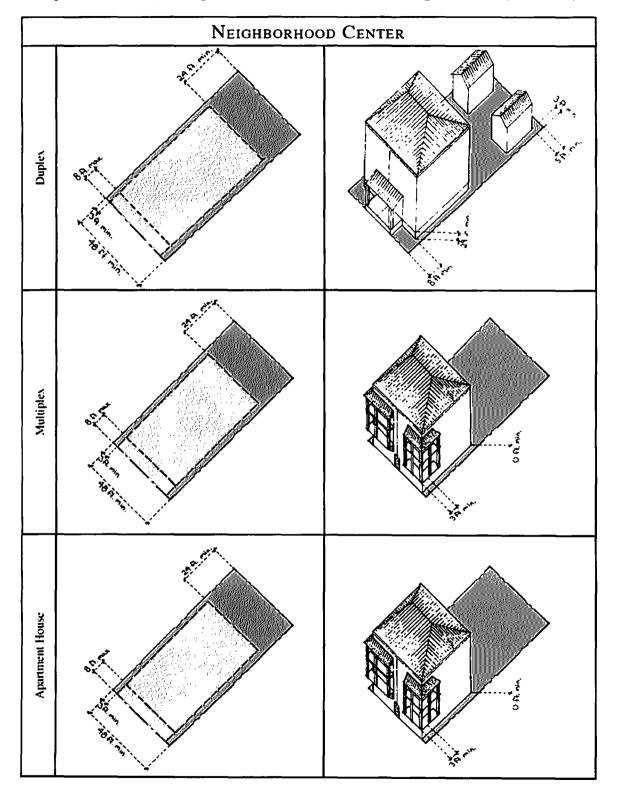


Figure 106-2379(b): Neighborhood General Lot and Building Standards

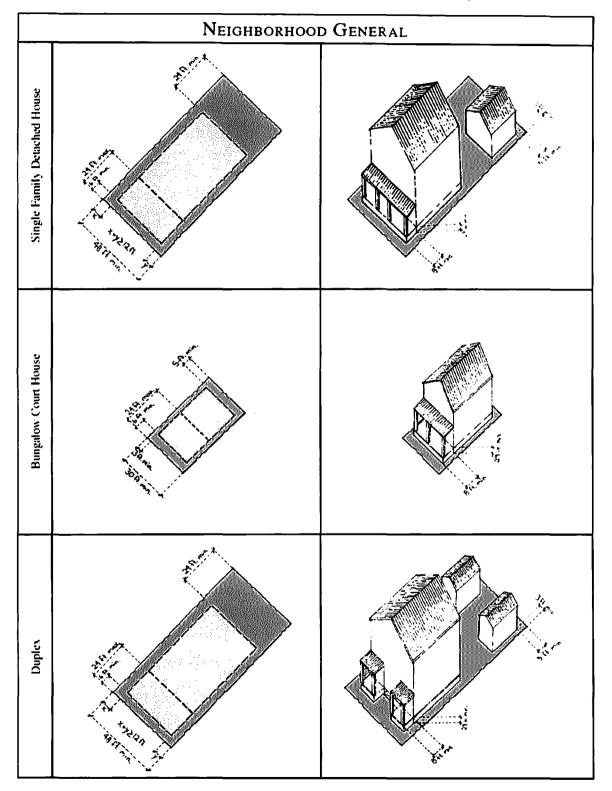
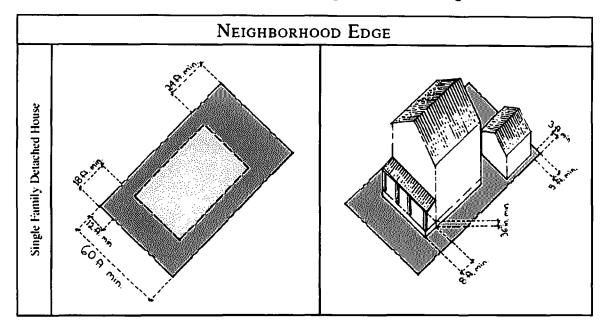


Figure 106-2379(c): Neighborhood Edge Lot and Building Standards



(e) Development Standards Applicable to All Neighborhood Zones:

(1) Principal Building and Yard.

- a. Stoops, balconies, porches, and bay windows may encroach within front and corner side setbacks. Balconies and Arcades may encroach within the right-of-way the width of the sidewalk only in the Neighborhood Center zone.
- b. Double frontage buildings shall have the required front setback along both frontages unless otherwise designated on the Regulating Plan.
- c. Buildings shall show 2, 4, or 6, projecting corners to frontage, but no more than 6.
- d. Attached buildings on corner lots may move required front setback forward or backward a maximum of 6'.
- e. Fences, garden walls, and hedges may be built on property lines or as a continuation of building walls.

(2) Principal Building Height.

- a. Within the Traditional Neighborhood Development, building height is measured from grade to average height of the highest roof surface.
- b. Residential ground floors shall have a minimum height of 9'. Commercial ground floors shall have a minimum height of 12'.

- c. Structures such as, but not limited to, observation towers shall be allowed to reach an accessible height of 60 feet if all of the following conditions are met:
 - 1. Structure is constructed on other than residential lot.
 - 2. Structure with a footprint of 250 square feet or less.
 - 3. Structure that is uninhabitable.
 - 4. Structure meets conditions for construction stated by Beaufort County building codes and local fire officials.
- d. Church steeples and other architectural features shall be allowed to reach a height of 100 feet from finished grade.

(3) Accessory Structures.

- a. Accessory structures shall have a maximum of 625 habitable square feet.
- b. Maximum building height shall be 22', measured from grade to eave.
- c. Home occupational uses are permitted within an accessory structure if the activity is that of the property owner and the property owner is in residence in the primary dwelling. Accessory units cannot be rented to businesses.
- d. Only one habitable accessory structure with a kitchen permitted per residential lot.
- e. Accessory Dwelling Units shall follow the standards set forth in Sec. 106-1188.
- (4) Garages. Front loaded garages are permitted on lots with widths of 50' or greater, and the following shall be used to reduce the impact of drives and garages (figure 106-2378(b)):
 - a. Garages shall be recessed from the primary building façade a minimum of 20' with a drive of no more than ten feet in width providing access and may include pervious medians.
 - b. Side load front garages shall be used on at least 40 percent of lots where the garage is not to the rear of the lot.

(5) Live Work Units.

- a. Uses within the live work units are limited to those uses that are permitted in the Neighborhood Zone in which the unit is located.
- b. In the Neighborhood Center Zone, where there is a mix of residential and non-residential uses in a live-work Unit, residential uses are limited to the second, third and fourth floors.
- c. In the Neighborhood General Zone, non-residential uses are limited to the first floor.

Side and Rear
Garages

Side Load
Front Garages

Hour Glass Driveway

Figure 106-2379(e) VEHICULAR GARAGE ACCESS

(6) Parking.

- a. Parking shall be 2 per principal dwelling unit; 1 per apartment unit; and 1 per every 400 square feet of commercial use.
- b. Required parking shall include on street parking along the frontage.
- c. Required parking in the Neighborhood Center shall include mid-block parking, on street parking, and private parking as long as the parking spaces are within 700' of the intended use.
- (7) Lot and Building Standards Applicable to All Neighborhood Zones. Housing types used in traditional neighborhood developments are contained in table 106-2379. Housing types and lot configurations are illustrated in figures 106-2379(a), 106-2379(b), and 106-2379(c).

Sec. 106-2380. Civic Open Space

Each Neighborhood Zone shall assign at least 5% of its area to appropriate types of civic open spaces. Civic open space shall be counted as part of the minimum open space required by table 106-1526. Formal activity areas are encouraged to be built into open spaces. These include fountains, formal gardens and sitting areas, gazebos or similar facilities. These should serve the residents and provide a sense of identity to the various open spaces. The concept plan and preliminary plan shall provide increasing detail on the types of structures to be provided. Six

types of civic open spaces – parks, boulevards, greens, squares, plazas, playgrounds – are permitted and shall conform to the following standards:

- (1) Parks. Park areas shall be designed to provide a range of unstructured recreational opportunities for the development's residents. A park may be independent of surrounding building frontages. Its landscape shall consist of paths and trails, meadows, water bodies, woodland and open shelters, all naturalistically disposed. Parks may be lineal, following the trajectories of natural corridors. The minimum size shall be ½ acres. Golf courses may be counted toward park space; however, fairways must be deleted from reserve area calculations.
- (2) Boulevards. A divided street with a reserve area in the center is considered a boulevard. In order to qualify as civic open space, the median shall be at least 20 feet wide feet, with a minimum area of 5,000 square feet. Such areas shall be designed to permit passive or active recreational use by the community where appropriate.
- (3) Greens. Greens are smaller reserve areas available for unstructured recreation. A green may be spatially defined by landscaping or building frontages. Its landscape shall consist of lawn and trees, naturalistically disposed. The minimum size shall be ½ acre and the maximum shall be 8 acres.
- (4) Squares. Squares are a reserve area available for unstructured recreation and civic purposes. A square is spatially defined by building frontages. Its landscape shall consist of paths, lawns and trees, formally disposed. Squares shall be located at the intersection of important thoroughfares. The minimum size shall be ¼ acre and the maximum shall be 5 acres.
- (5) Plazas. Plazas are a reserve area available for civic purposes and commercial activities. A plaza shall be spatially defined by building frontages. Its landscape shall consist primarily of hardscaping. Trees are optional but encouraged. Plazas should be located at the intersection of important streets. The minimum size shall be ½ acre and the maximum shall be 2 acres.
- (6) Playgrounds. Playgrounds are a reserve area designed and equipped for the recreation of children. A playground should be fenced and may include an open shelter. Playgrounds shall be interspersed within residential areas and may be placed within a block. Playgrounds may be included within parks and greens. There shall be no minimum or maximum size.

Sec. 106-2381. Traditional Neighborhood Thoroughfare Standards

- (a) General Standards.
 - (1) Thoroughfares are intended for use by vehicular and pedestrian traffic and to provide access to lots and Community Reserve Areas.
 - (2) Thoroughfares shall generally consist of vehicular lanes and public frontages.

- (3) Thoroughfares shall be designed in context with the urban form and desired design speed of the Neighborhood Zones through which they pass. The public frontages of thoroughfares that pass from one Neighborhood Zone to another shall be adjusted accordingly or, alternatively, the Neighborhood Zone may follow the alignment of the thoroughfare to the depth of one lot, retaining a single public frontage throughout its trajectory.
- (4) Within the most rural zones (Neighborhood Edge), pedestrian comfort shall be secondary consideration of the thoroughfare. Design conflict between vehicular and pedestrian generally shall be decided in favor of the vehicle. Within the more urban Neighborhood Zones (Neighborhood General and Neighborhood Center), pedestrian comfort shall be a primary consideration of the thoroughfare. Design conflict between vehicular and pedestrian movement generally shall be decided in favor of the pedestrian.
- (5) The thoroughfare network shall be designed to define blocks not exceeding the sizes set forth in this chapter. The perimeter shall be measured as the sum of lot frontage lines. Block perimeter at the edge of the development parcel shall be subject to approval by the DRT.
- (6) All thoroughfares shall terminate at other thoroughfares, forming a network. Internal thoroughfares shall connect wherever possible to those on adjacent sites. Cul-de-sacs shall be subject to approval by the DRT to accommodate specific site conditions only.
- (7) No more than 20 % of lots within any neighborhood zone shall front a passage or a shared pedestrian courtyard (bungalow court).
- (8) Curbless thoroughfares that do not have on-street parallel parking shall have a minimum asphalt width of 18' with 1' of stabilized shoulder on each side to meet emergency access standards. This standard also applies to curbless one-way thoroughfares with on-street parallel parking on one side.
- (b) Vehicular Lanes. Thoroughfares may include vehicular lanes in a variety of widths for parked and for moving vehicles, including bicycles. The standards for vehicular lanes shall be as shown in Table 106-2381.
- (c) Thoroughfare Landscaping Standards. The following landscaping standards apply to street trees, lawns, and other landscaping within the rights-of-way of thoroughfares within the traditional neighborhood development. Landscaping shall meet the requirements prescribed in Table 106-2381. Tree spacing may be adjusted by the DRT to accommodate specific site conditions.

(1) Neighborhood Edge.

- a. Landscaping shall include trees of various species, naturalistically clustered, as well as understory.
- b. The introduced landscape shall consist primarily of native species requiring minimal irrigation, fertilization and maintenance. Lawns should be minimal.

Table 106-2381: Thoroughfare Standards

Thoroughfare Type	Neighbor- hood Zones	Design Speed	Right of Way Width	Pavement Width (from face of curb)	Traffic Flow / Lane Width	No. of Parking Lanes	Curb Type	Curb Radius	Planter Width	Planter Type	Sidewalks	Sidewalk Width
Commercial Street A	Center	20-25 MPH	68'	36'	Two-way / 10'	2	Raised Vertical	10' max	5'	Individual Tree Wells	Both Sides	16'
Commercial Street B	Center	20-25 MPH	60'	36'	Two-way /	2	Raised Vertical	10' max	5'	Individual Tree Wells	Both Sides	12'
Commercial Drive	Center	20 MPH	40' (each way)	18'	One-way /	1	Raised Vertical / Swale	10' max at curb / 25' max at swale	5' at curb	Individual Trec Well	One side	12'
Street	Center	20 MPH	50'	28'	Two-way / 10'	1	Raised Vertical	10' max	5'	Individual Tree Well or Continuous	Both sides	5'-11'
Residential Street A	Center and General	20 MPH	50'	26'	Two-way / 9'	1	Raised Vertical	15' max	7'	Continuous	Both sides	5'
Residential Street B	General	20 MPH	40'	18'	Two-way / 9'	0	Swale	15' max	6'	Continuous	Both sides	5'
Urban Drive	Center and General	20 MPH	48'	26'	Two-way / 9'	1	Raised Vertical / Swale	15' max at curb / 25' max at swale	5' at curb	Individual Tree Grate	One side	12'
Residential Drive	Center, General, Edge	20 MPH	40'	18'	One-way /	1	Raised Vertical / Swale	15' max at curb / 25' max at swale	7' at curb	Continuous	One Side	5'
Residential Road A	General and Edge	20-25 MPH	50'	18'	Two-way / 9'	0	Swale	25' max	11' both sides	Continuous	One Side	5'
Residential Road B	Edge	20-25 MPH	40'	18'	Two-way / 9'	0	Swale	25' max	6'-16' both	Continuous	Walking Path Optional	5'-8'
Rear Alley	Center, General, and Edge	NA	24'	12' pervious material	One-Way Yield / 12'	0	Swale	15' max	NA	NA	NA	NΛ
Pedestrian Passage	Center, General, and Edge	NA	12'	varies	NA	NA	NA	NA	3' minimum	Continuous	NΛ	Varies

- (2) Neighborhood General. Landscaping shall include trees planted in a regularly-spaced allee pattern of single or alternated species with shade canopies of a height that, at maturity, clears at least one story.
- (3) Neighborhood Center.
 - a. Landscaping shall include trees planted in a regularly-spaced, allee pattern of single species with shade canopies of a height that, at maturity, clears at least one story. At retail frontages, the spacing of the trees may be irregular, to avoid visually obscuring the shopfronts.
 - b. Streets with a right-of-way width of 40 feet or less shall be exempt from the tree requirement.

Sec. 106-2382. Workforce Housing

A minimum of 10% of the dwelling units in a Traditional Neighborhood Development shall be workforce housing units. The location of workforce housing units shall be shown on the conceptual plan. A workforce housing agreement shall be submitted with the conceptual plan that delineates how the TND will meet all of the requirements provided in Section 106-2382.

- (a) Location of Workforce Units. Except as provided in Section 106-2382(g) workforce housing units shall be built on the site of the Traditional Neighborhood Development.
- (b) Timing of Development. The workforce housing agreement shall include a phasing plan which provides for the timely development of the workforce housing units as the TND is built out. The phasing plan shall provide for development of the workforce housing units concurrently with the market rate units.
- (c) *Unit Size.* Workforce housing units shall accommodate diverse family sizes by including a mix of studio, one, two and three-bedroom units as determined by the Development Review Team.
- (d) Exterior Appearance. Workforce housing units shall be visually compatible with the market rate units. External building materials and finishes shall be the same type and quality for workforce housing units as for market rate units.
- (e) Affordability Agreement. Prior to issuing a certificate of occupancy, an agreement in a form acceptable to the County that addresses price restrictions, homebuyer or tenant qualifications, long-term affordability, and any other applicable topics of the workforce housing units shall be recorded with the County Register of Deeds. This agreement shall be a covenant running with the land and shall be binding on the assigns, heirs and successors of the applicant. Workforce housing units that are provided under this section shall remain as workforce housing for a minimum of 5 years from the date of initial owner occupancy for ownership workforce housing units.

(f) Occupancy Requirement.

(1) Rental Units. Any person who occupies a rental Workforce Unit shall occupy that Unit as his or her principal residence.

- (2) For-Sale Units. During the period of affordability the owner who purchases a for-sale workforce housing unit shall occupy that unit as his or her principal residence.
- (g) Provision of Workforce Housing Units Off-Site. If it is not feasible to develop workforce housing units within the TND, an applicant may develop, construct or otherwise provide workforce units equivalent to those required in this section off-site. All requirements of this ordinance that apply to on-site provision of workforce units, shall apply to provision of off-site workforce units. In addition, the location of the off-site units to be provided shall be approved by the Development Review Team as an integral element of the review and approval process. Off-site units may be located in a neighboring municipality.
- (h) Fees-in-Lieu-of Workforce Housing Unit Provision. An applicant may opt to contribute to an established local housing trust fund to be used for the development of workforce housing in lieu of constructing and offering workforce units within the locus of the proposed development or off-site. The fee will be calculated as the amount required to provide the workforce housing unit discount necessary to make the unit workforce (e.g. median sale price of market rate unit minus maximum sale price of a three-bedroom workforce dwelling unit). Fees in lieu of unit payments shall be made according to the schedule set forth in Section 106-2382(b).
- (i) Restrictions on Resale. Each workforce unit created in accordance with this ordinance shall have limitations governing its resale. The purpose of these limitations is to preserve the affordability of the unit and to ensure its continued availability for workforce income households. The resale controls shall be established through a restriction on the property and shall be in force for a period of five (5) years. Sales beyond the initial sale to a qualified workforce income purchaser shall include the initial discount rate between the sale price and the unit's appraised value at the time of resale. This percentage shall be recorded as part of the restriction on the property noted in Section 106-2382(e). For example, if a unit appraised for \$100,000 is sold for \$75,000 as a result of this ordinance, it has sold for 75 percent of its appraised value. If, several years later, the appraised value of the unit at the time of proposed resale is \$150,000, the unit may be sold for no more than \$112,500--75 percent of the appraised value of \$150,000.

DIVISION 3. LOT AND BUILDING STANDARDS FOR PLANNED, COMMUNITY USE AND MULTIFAMILY HOUSING DEVELOPMENTS

Sec. 106-2406. Scope.

Housing types used in planned and community developments or multifamily housing are contained in table 106-2406. Housing types and lot configurations are illustrated in figure 106-2406. The requirements for a mix of dwelling units are contained in table 106-2408. The following explanations describe the columns for table 106-2406; see sections 106-13 through 106-18 for the full and complete definitions of these terms.

AND MULTIFAMILY HOUSING DEVELOPMENTS

Sec. 106-2408. Dwelling unit mix requirements.

All planned and community developments shall meet the mix requirements (table 106-2408) regarding the number of different dwelling unit types that must be provided. The mix provides a variety of housing types to meet all residents' needs. If the development is to be phased, each phase shall contain a share of the largest unit types generally proportional to the percentage of the total dwelling units. Where more unit types are provided than required, the developer may determine the percentage of those types to be provided.

TABLE 106-2408. DWELLING UNIT MIX REQUIREMENTS FOR PLANNED AND COMMUNITY DEVELOPMENTS

ARTICLE V. USE REGULATIONS

DIVISION 1. GENERALLY

Sec. 106-1097. Uses generally.

- (a) All land uses or structures shall be permitted in zoning districts only as indicated in this division. All uses are subject to ZDA or DRT approval except placement of a single-family house on a single lot, which is subject to all applicable county building codes. Prohibited uses in any district shall not be permitted. The following symbols are used in table 106-1098:
 - (1) "Y" indicates a permitted use, where the use is permitted as a matter of right subject to all performance standards.
 - (2) "N" indicates a prohibited use.
 - (3) "L" indicates a use whose permission is limited, depending on locational, design, or other criteria of division 2 of this article being met for the proposed site. Not all properties may meet these requirements, thus limiting the sites upon which the use may be built.
 - (4) "LC" designates a limited use that is permitted only in one of the residential community use options, meeting all other criteria of division 2 of this article and community design standards in division 2 of article XI of this chapter.
 - (4) "TND" designates a limited use that is permitted only in the Traditional

 Neighborhood Development option, meeting all other criteria of division 2 of this article and the standards in division 2 of article XI of this chapter.
 - (5) "S" indicates a use permitted only if a special use permit is approved by the zoning board of appeals per subdivision IV of division 3 of article III of this chapter. The use must conform to the locational, design, or other conditions of division 2 of this article. Not all properties may meet these requirements, thus limiting the sites upon which the use may be built.
- (b) Military (M) district permissions are not included since regulation of these lands is not under the jurisdiction of the county.

Sec. 106-1098. Use table.

According to generalized land uses, table 106-1098 lists the type of use permission in each district, as well as definitions for each use listed. References for additional limited and special use standards are also contained in this table and are detailed in division 2 of this article. Should a use not be identified in sections 106-13 through 106-18 or table 106-1098, refer to division 4 of article III of this chapter pertaining to administrative interpretations. See articles V, VI and VII of this chapter for additional standards.

TABLE 106-1098. GENERAL USE TABLE [Note: Only those Land Use Categories with Proposed Changes are Shown]

	Priori	ty Are	as					Run	al Area	ıs			
Land Use	Ū	S	CR	CS	RD	LI	IP	R	RR	RB	RC	Additional Standards (See Section)	Use Definition
AGRICULTU			1	Т	1			1					
Agriculture	N	L	N	N	N	N	N	Y	Y	Y	S	106-1156	Crop (see below: Clearcutting, #3) and animal production, plant nurseries, tree farms. (NAICS 111, 112)
Forestry	L	L	L	L	L	L	L	L	L	L	S	106-1157	Perpetual management, harvesting and enhancement of forest resources for ultimate sale or use of wood products, requiring replanting, and subject to S.C. Forestry Commission BMPs. (NAICS 113)
Clearcutting	L	L	L	L	L	L	L	L	L	L	S	106-1158	1. Management, harvesting and use of forest or woodland (NAICS 113) for sale or use of wood products, without replanting or regeneration of the tree crop. 2. Clearing, grubbing or other destruction and cutting of ground cover, grading or otherwise moving the topsoil, or burning of the vegetative cover of more than 10,000 sq. ft. of land. Landscaping improvements to private residential properties shall not be considered clearcutting, and shall not require a development permit. 3. Cultivation of any land as an agricultural use, and gardens of less than 10,000 sq. ft. shall not be considered clearcutting, and shall be a permitted use.
Farmstead	N TND	L	N	N	N	N	N	Y	Y	Y	S	106-1159	Residential-agricultural unit in which the land is used for agriculture and residential purposes by the owner/operator of the agricultural operation.
Farmworker housing	N	N	N	N	N	N	N	L	N	N	N	106-1159(a)	Housing located on farmsteads for temporary occupancy during seasonal farming activity. Farmworker housing is exempt from permit requirements. This type of housing may be provided at one unit per 50 acres for the first 100 acres, and one unit per each 100 acres after that.

1	Priorit	ty Areas	 }					Rura	al Area	ıs		T	
Land Use	U	S	CR	CS	RD	LI	ΙP	R	RR	RB	RC	Additional Standards (See Section)	Use Definition
Commercial stables	TND	S	N	S	N	S	N	L	Y	Y	N	106-1160	Stabling, training, feeding of horses, mules, donkeys, or ponies, or the provision of riding facilities for use other than by the resident of the property, including riding academies. Also includes any structure or place where such animals are kept for riding, driving, or stabling for compensation or incidental to the operation of any club, association, ranch or similar purpose.
Agricultural support services	N	N	Y	Y	N	Y	N	L	Y	Y	N	106-1161	Farm supply services, equipment dealers, grain storage, veterinary uses for agricultural animals and seasonal packing sheds, pet care services. (NAICS 1151, 1152, 49313, 4225, 54194, 812910)
RESIDENTIAL U				,						,		_	
Single-family detached	Y	Y	N	N	N	N	N	Y	Y	Y	Y	N.A.	Detached dwelling unit intended for only one family. Includes any one-family dwelling unit which complies with the county building code.
Single-family cluster	N	Y	N	N	N	N	N	Y	N	N	Y	N.A.	Two or more single-family detached residential uses in a subdivision, or on an individual lot that include, as part of the subdivision or lot design, significant common open space.
Family compound	N	N	N	N	N	N	N	Y	Y	Y	N	article [X	Form of traditional rural development which provides affordable housing for family members allowing additional family dwelling units on, and/or subdivisions of, a single lot owned by the same family for at least 50 years.
Planned	L	L	N	L	N	N	N	L	N	N	N	106-1186, articles VI and XI	A development that consists of two or more of the following housing types: single-family, single-family lot line, village houses, patio houses, atrium houses, townhouses of several types, duplexes, multiplexes and apartments. Such developments shall be planned as a unit.
Multifamily	L	L	N	L	N	N	N	N	N	N	N	106-1187, articles VI and XI	This use permits duplexes, multiplexes and apartments only.
Commercial apartment	Y	LC TND	Y	Y	N	N	N	LC N	N	N	N	N.A.	One to four dwelling units located above or to the rear of a nonresidential structure on the same lot.

	Prior	ity Area	as					Run	al Area	ıs			
Land Use	U	S	CR	CS	RD	LI		R	RR	RB	RC	Additional Standards (See Section)	Use Definition
Community- small scale	*	N	N	N	N	N	N	¥	N	N	N		The details of this use are found in articles VI and XIA form of planned development that is of such scale, extent and design that it creates a community with a mix of residential and nonresidential land uses and a clear sense of identity. Design potential includes small, medium, and large communities depending on the applicable zoning district.
Community - medium scale	¥	N	N	N	N	Ŋ	N	¥	N	¥	N		
Community - large scale	¥	¥	N	N	N	N	N	14	H	N	N		
Traditional Neighborhood Development	L	L	N	N	N	N	N	N	N	N	N	Article XI	
Group home	Y	Y	N	N	N	N	N	Y	Y	Y	N	N.A.	A building that would otherwise be categorized as a single-family home, except for the fact that the number of unrelated individuals living in the unit does not qualify under the definition of family. The operation of a group home shall be self-operating and controlled by the residents in a family living environment, as opposed to an institutional environment, whereby operations are mainly controlled by a professional staff. If the unit would otherwise qualify as other types of dwelling units defined in this chapter, such as apartment or attached housing, then the use shall be treated as such. Not included are co-ops, nursing homes,
													other institutional residential and boardinghouse types of operations since these are institutional or commercial lodging uses.

	Prior	ity Area	as					Rura	al Area	ıs			
Land Use	U	S	CR	CS	RD	LI	ΙP	R	RR	RB	RC	Additional Standards (See Section)	Use Definition
Manufactured home community	L	L	N	N	N	N	N	L	N	N	N	106-2409	A parcel of land planned and improved for the placement of three or more manufactured homes for use as residential dwellings where home sites within the development are leased to individuals who retain customary leasehold rights. Subdivision of land as a single-family detached, single-family cluster, family compound, planned community or small single-family affordable land use and intended for fee-simple sale of lots for manufactured homes does not constitute it being defined under this use. For purposes of this definition, a manufactured home is a residential dwelling built in accordance with the Federal Manufactured Home Construction and Safety Standards (FMHCSS). This does not include recreational vehicles, travel trailers or motorized homes licensed for travel on highways, nor manufactured housing units designed and built to meet applicable requirements of the South Carolina Modular Buildings Construction Act.
Small single- family, affordable	L	L	N	L	N	Z	N	N	N	N	N	106-2104	An affordable residential unit especially designed and built to serve the needs of individuals or small households who need small, compact, affordable housing. It is not intended to meet the needs of large families. Three types of housing are provided: (i) single-family detached one story, (ii) single-family detached two story, and (iii) single story attached. The small scale of these units permits them to fit into existing neighborhoods without threatening the neighborhood character.
Accessory dwelling unit	L	L	N	N	N	N	N	L	L	L	N	106-2106	A second dwelling unit either in or added to an existing single-family detached dwelling, or in a separate accessory structure on the same lot as the main dwelling, for use as a complete, independent living facility.

	Prior	ity Area	ıs					Rura	ıl Arca	s			
Land Use	Ū	S	CR	CS	RD	LI	IP	R	RR	RB	RC	Additional Standards (See Section)	Use Definition

INSTITUTIONAL	. USES												
Assembly and worship, large	L	L	Y	L	N	N	N	Ĺ	N		N	106-1246	Museums, libraries, aquariums, cultural or arts centers, historic sites and churches with or without schools (except Sunday schools occupying no more than 50 percent of the floor area) as part of the complex and having 15,000 or greater square feet of floor area. (NAICS 6111, 8131, 8134) Places of worship may establish "on-site" social programs such as health care, food banks, child care, and the like as accessory uses in the principal structure and/or auxiliary buildings. These uses must be nonprofit. The sum of all principal and accessory structures may not exceed the allowable floor area ratio for the use / district. Additionally, the floor area of all accessory uses may not exceed the floor area of the principal building. (NAICS 624210, 624410, 813212, 8134)
Assembly and worship, small	Y	Y	Y	Y	N	N	N	L	L	L	N	106-1247	Museums, aquariums, cultural or arts centers, historic sites and churches with no schools (except Sunday schools occupying no more than 50 percent of the floor area) as part of the complex and having less than 15,000 sq. ft. of floor area. In the rural district, there shall be no minimum lot size for this use when less than 15,000 sq. ft. of floor area, and/or when no school is involved. (NAICS 6111, 8131, 8134) This use includes all cemeteries. (NAICS 81222) Places of worship may establish "on-site" social programs such as health care, food banks, child care, and the like as accessory uses in the principal structure and/or auxiliary buildings. These uses must be nonprofit. The sum of all principal and accessory structures may not exceed the allowable floor area ratio for the use / district. Additionally, the floor area of all accessory uses may not exceed the floor area of the principal building. (NAICS 624210, 624410, 813212, 8134)
Colleges and professional schools	S	S	N	S	L	N	N	S	N	N	N	106-1248	Colleges, universities, and professional schools; other advanced education. (NAICS 6112, 6113)

Prior	ity Area	ıs					Rura	ıl Area	ıs			
Ü	S	CR	CS	RD	LI	ΙP	R	RR	RB	RC	Additional Standards (See Section)	Use Definition
L	L		L				S		S	N	106-1248	Institutions of learning or instruction primarily catering to minors, whether public or private, which are licensed by either the county or the state. The definition includes nursery schools, kindergarten, elementary schools, middle schools or any special institution of learning under the jurisdiction of the state department of education catering to those age groups. This does not include charm schools, dancing schools, music schools or similar limited schools.
L	L	N	L	N	N	N	S	N	S	N	106-1248	Institutions of learning or instruction primarily catering to minors, whether public or private, which are licensed by either the county or the state. The definition includes senior high schools or any special institution of learning under the jurisdiction of the state department of education catering to those age groups. This does not include professional and vocational schools, charm schools, dancing schools, music schools or similar limited schools nor public or private universities or colleges.
L	Y	Y	Y	N	N	N	S	N	N	N	106-1249	1. Convents or monasteries.
												2. Skilled nursing facility. Twenty-four hour care to ill persons in a controlled setting providing daily and medical care. Residents often have limited or no mobility. Requires licensing. 3. Assisted living facility. Residential care facility catering to the frail elderly who require assistance with daily activities. Requires licensing. 4. Independent living facility. Facility catering to more mobile, healthy senior adults. Individual living units may contain kitchens, while common dining is available. Planned recreation, housekeeping, transportation, etc. may also be provided. Does not require
	L	L L	L L N	L L N L	L L N L N	L L N L N N	L L N L N N N L N N N	L L N L N N N S	U S CR CS RD LI IP R RR L L N L N N N S N L L N L N N N S N	L L N L N N N S N S	U S CR CS RD LI IP R RR RB RC L L N L N N N S N S N L L N L N N N S N S N	U S CR CS RD LI IP R RR RB RC Additional Standards (See Section)

	Priori	ty Areas	S					Rura	l Area	s	<u> </u>		
Land Use	U	S	CR	CS	RD	Li	1P	R	RR	RB	RC	Additional Standards (See Section)	Use Definition
													5. Sheltered care facilities or group living facilities where the residents live in an institutional environment and are generally under the care or control of staff. All sheltered care, group care, and group homes, (total occupancy >8) shall be considered institutional residential use. These residents would be members of an institution, have institutional care, or would be treated by staff in an institutional setting rather than living independently. (NAICS 623, 62422, 62423)
													6. Institutional housing where there is commercial rental or condominium ownership combined with any of the following: common food service, nursing, or health care. Assisted living facilities shall also be included. (NAICS 623311, 6239, 624229) 7. Dormitories, fraternities, or sororities.
	!												8. Schools with live-in facilities on site, other than universities, colleges or preparatory schools. (NAICS 61111)
													9. Emergency shelters and residential substance abuse facilities. (NAICS 62322)
Day care, commercial (Day care, family, see home uses)	L	L	L	Y	L	Y	L	L	Y	L	N	106-1250	All day care facilities not classified as "Day care, Family" and including more than eight children. (NAICS 62441)
Protective care	N	N	N	N	N	N	N	S	Z	N	N	106-1251	Housing where the residents are assigned to the facility and are under the protective care of the county, state, or federal government. This use includes jails, prisons, work release, other similar facilities, and psychiatric hospitals. (NAICS 92214, 6222)
Local utilities	Y	Y	Y	Y	Y	Υ	Υ	Y	Y	Y	L	106-1252	Utility substations or transmission and local distribution facilities, including telephone, and all government-owned utilities. Not included are generation facilities, storage of combustibles, regional facilities, and landfills or mining operations. (NAICS 221122, 22121)

	Prior	ity Area	s					Rura	ıl Area	ıs			
Land Use	U	S	CR	CS	RD	LI	IP	R	RR	RB	RC	Additional Standards (See Section)	Use Definition
Public services	Y	Y	Y	Y	Y	Y	Y	L	Y	Y	N	106-1255	These uses include emergency service, buildings, or garages (e.g., ambulance, fire, police, rescue, and public works) or other garages or areas where vehicles are stored and dispatched. (NAICS 62191, 92212, 92216, see office uses, below)
Government office	L	L	Y	Y	Y	Y	L	N N	N	S	N	106-1253	County, state, or federal office buildings or other facilities that are primarily devoted to public office uses or services. (NAICS 921, 92211, 92213, 923)
Recreational institutional	Y	L	Y	Y	N	N	N	S	S	S	N	106-1254	Nonprofit organizations chartered to provide community-based recreational services.
COMMERCIAL U					·		1					,	
Adult uses (not indoor gambling)	N	N	N	N	N	L	N	N	N	N	N	106-1281	1. Adult bookstore. Establishment having, as a substantial or significant portion of its stock in trade, books, magazines or other periodicals which are distinguished or characterized by their emphasis on matter depicting, describing or relating to specified sexual activities or specified anatomical areas, as defined in this chapter, or an establishment with an area or section devoted to the sale or display of such material.
													2. Adult entertainment establishment. Enclosed building used for presenting material and/or conduct distinguished or characterized by an emphasis on matter depicting, describing or relating to specified sexual activities or specified anatomical areas, as defined in this chapter, for observation by patrons therein. This includes bars, restaurants, movie theaters, theaters, peep shows, strip halls, special cabarets, physical culture establishments, photographic studios, or any other normally permitted use where specified sexual activities are displayed, or where specified anatomical areas are exposed to customers. (NAICS 71399, 72241)

	Prior	ity Area	ıs					Rura	l Area	ıs			
Land Use	U	S	CR	CS	RD	Li	1P	R	RR	RB	RC	Additional Standards (See Section)	Use Definition
													3. Massage parlors. Establishments offering massage, manipulation, rubbing, vibration, stroking or tapping of the human body with the hand or an instrument, staffed by one or more persons who do not belong to any nationally recognized massage therapy association, or by persons who are not graduates of any recognized training school in massage therapy.
Bed and breakfast	S	S	N	N	N	N	N	S	N	N	N	106-1282	This is any place of lodging in which there are no more than eight guestrooms, or suites of rooms available for temporary occupancy for varying lengths of time, with compensation to the owner, by the general public, and in which meals may be prepared for them, provided that no meals may be sold to persons other than such guests, and that the owner resides therein as his principal place of residence. (NAICS 721191)
Body branding, body piercing and tattoo facilities	N	N	N	N	N	L	N	N	N	N	N	106-1283	An establishment whose principal business, either in terms of operation or as held out to the public, is the practice of one or more of the following: (1) any invasive procedure in which a permanent mark is burned into or onto the skin using either temperature, mechanical or chemical means (2) creation of an opening in the body of a person for the purpose of inserting jewelry or other decorations (3) placing of designs, letters, figures, symbols, or other marks upon or under the skin of any person, using ink or other substances that result in the permanent coloration of the skin by means of the use of needles or other instruments designed to contact or puncture the skin. This definition for the purpose of this code does not include ear piercing.
Commercial lodging (hotel and motel)	Y	N	Y	Y	L	Y	N	LC N	N	N	N	106-1284	Hotels, motels, boardinghouses and roominghouses, or a building or group of buildings offering transient lodging accommodations on a daily rate to the general public. Additional services may include a restaurant, meeting rooms, and recreational facilities. (NAICS 7211, 7213)

		ity Areas					,	Rura	l Area	-			
Land Use	U	S	CR	CS	RD	LI	IP	R	RR	RB	RC	Additional Standards (See Section)	Use Definition
Commercial retail, neighborhood	L	LC TND	Y	L	Z	Y	N	N N	Z	L	N	106-1285	The maximum size of any neighborhood commercial retail use shall be 10,000 sq. ft. These uses are retail uses that primarily serve their immediate neighborhoods, and include the following types: 1. Hardware stores
													2. Grocery store with general merchandise for resale, with limited uses allowable in CS and CP districts up to 40,000 sq. ft., exclusive of 10,000 sq. ft. of ancillary uses 3. Food and beverage stores
			ļ 	ļ	_								Boutiques, gift shops, antique shops, liquor stores, bookstores and drugstores Garden centers
													6. Vehicular service uses, as listed elsewhere in this table.
Commercial retail, traditional shop	N	N	N	N	N	N	N	L	L	L	N	106-1286	This use reflects existing small, traditional, community-oriented necessity stores found in rural areas that sell mainly grocery items and household supplies, but not gasoline. Since these are neighborhood oriented, their maximum size is 1,500 sq. ft. Certain limitations to this use are intended to preserve the character of the communities that they serve.
Commercial retail, regional	N	N	Y	N	N	L	N	N	N	L	N	106-1287	These uses include all retail uses in neighborhood commercial, but which exceed the service character and scale of neighborhood commercial, above. Any retail use having exterior sales or storage shall be considered regional commercial, even if its scale does not require that. In addition to the types of retail uses listed in neighborhood commercial above, the following uses shall be permitted: 1. All miscellaneous retail not included in neighborhood commercial, above
						_	-						Clothing and accessory stores Furniture stores
													Paint, glass, wallpaper specialty stores
													5. Greenhouses (retail only and with garden supplies)
													Repair shops and related services Vehicular sales, rental and service uses, listed elsewhere in this table Hospitals and medical facilities

	Priori	ty Areas	s					Rura	l Area	s			
Land Use	U	S	CR	CS	RD	LI	IP	R	RR	RB	RC	Additional Standards (See Section)	Use Definition
Conference center	Y	N	Y	Y	Y	Y	N	LC N	N	N	N	N.A.	One or more buildings owned by a business entity in which there are no more than ten guestrooms, or suites of rooms, available for temporary occupancy for varying lengths of time, by employees, customers, and other persons whose presence in the building coincides with a particular meeting occurring at the venue. (NAICS 72111 part)
Drive-through restaurant	TND	LC TND	Y	L	N	L	N	N	N	N	N	106-1288	Drive-in and drive-through restaurants that provide service to customers while in their vehicles. This use may include inside service to customers, as well.
Office	L	L	Y	Y	L	Y	L	FC N	N	L	N	106-1289	Building or buildings wherein operations are predominantly administrative, professional or clerical, and includes the following:
													Finance, banks, trusts, savings and lending (NAICS 521, 522, 525) Security, commodity brokers and
	<u> </u>												investment services (NAICS 523)
													3. Insurance carriers, agents, brokers, and services (NAICS 524)
	ļ <u> </u>												4. Real estate services (NAICS 531)
						ļ							5. Professional and technical services (NAICS 54115419)
													6. Business services (NAICS 55, 5611 5616, 5619, 8139)
		<u> </u>		<u> </u>									7. Health services (NAICS 621)
													8. Social services (NAICS 624) (except care facilities)
													9. Educational services, such as business schools (NAICS 6114), technological, and trade schools (excluding public and private schools defined as institutional) (NAICS 6115)
													10. Civic and social organizations (NAICS 81328134)
													11. Agricultural support and services (offices only) (NAICS 115)
													12. Governmental offices (NAICS 92 excluding public service)
													13. Parking lots (NAICS 81293)
													14. Contractor's office without exterior storage (NAICS 233)
Restaurant	L	LC TND	Y	Y	L	Y	N	LC N	N l Area	L	N	106-1290	Establishment that serves food and beverages to persons seated within the building. Outside terrace or sidewalk seating is permitted subject to all other required codes. Bars, taverns, saloons and nightclubs are permitted subject to applicable state liquor licensing requirements and standards. (NAICS 722110)
Land Use	U	ty Areas	CR	CS	RD	LI	IP	Rura	RR	RB	RC	Additional	Use Definition
												Standards (See Section)	

Services	L	L	Y	Y	N	L	N	N N	N	L	N	106-1291	A wide variety of personal and commercial services including the following:
													1. Educational services (NAICS 611 except 611512, 61162)
		I											2. Social assistance (NAICS 624)
													3. Hospitals and medical laboratories (NAICS 339116, 62151, 62211, 62221, 62231), including general medical and surgical hospitals, and specialty hospitals, except alcoholism, drug, rehabilitation.
													4. Kennel service and domestic
	- ļ			+	 	-	<u> </u>	-	<u> </u>	 	-		veterinary clinics (NAICS 11521)
													5. Postal service buildings, except regional distribution centers, couriers and messengers (NAICS 491, 492)
				_									6. Miscellaneous repair services and shops (NAICS 44311, 8112, 8113, 8114)
													7. Health and exercise clubs; dance
	 	 		1	r	-	-	-	-	 	<u> </u>		studios (NAICS 71394) 8. Parking lots (NAICS 81293)
	1	 		 	<u> </u> 			-		<u> </u>			9. Funeral homes (NAICS 81221)
			 	┼	┼	 	-	-	-		 	-	10. Laundry services (NAICS 8123)
		ļ		 	<u> </u>	+	<u> </u>	<u> </u>	<u> </u>		ļ		11. Personal services (NAICS 8121,
													8129, except body branding, body piercing and tattoo facilities.)
													12. Transit and ground passenger transportation (NAICS 485). (This use is excluded from the rural districts.)
													NOTE: Drive-through facilities are not permitted as part of this use.
Mixed use	Y	L TND	Y	Y	N	N	N	N	N	N	N	106-1293	A building containing two or more use categories with five or more residential dwelling units comprising a minimum of 25 percent of the total floor area.
													2. A building or group of buildings arranged around a pedestrian precinct, containing four or more different uses including: commercial retail, commercial lodging, office, service, residential, institutional, or exhibition center. Residential use shall be one of the required uses.
RECREATION A	AND AN	MUSEM	ENT L	JSES									
Campground	N	N	N	N	N	N	N	L	N	N	S	106-1321	Form of commercial lodging where guests bring tents, travel trailers, campers, or other similar forms of shelter to experience more rustic setting and natural environments. Campgrounds rent pads or spaces to the guests.

	Priori	y Areas	3					Rura	l Area	ıs			
Land Use	U	S	CR	CS	RD	LI	ΙP	R	RR	RB	RC	Additional Standards (See Section)	Use Definition
Commercial amusement, indoor	LC TND	LC TND	L	L	N	N	X	N N	N	N	Z	106-1322	Includes but is not limited to: bowling alleys, indoor sports arenas, movie theaters, performing arts companies, indoor skating rinks (ice or roller), amusement game machine complex, pool halls, and shooting arcades. (NAICS 512131, 7111, 7112 part, 7113, 712 part, 713 part)
Commercial amusement, indoor gambling	N	N	S	N	N	S	N	N	N	N	N	106-1323	The use of coin-operated gambling devices and includes video poker parlors, and secondary uses, as described by state law. (NAICS 7132 part, 71329)
Commercial amusement, indoor casino gambling	N	N	N	N	N	N	N	N	N	N	N	106-1323	Casino gambling for land-based or as a port of call for an ocean-going vessel.
Commercial amusement, outdoor	N	N	L	S	N	L	N	S	N	N	N	106-1324	Includes but is not limited to: fairgrounds, outdoor stadiums, racing facilities, rodeos, music arenas, theme parks, amusement parks, water slides, batting cages, shooting ranges, zoos, and botanical gardens. (NAICS 512132, 71311, 71212, 71213, 71219)
Indoor recreation	Y	Y	Y	Y	L	L	L	LC N	N	N	N	106-1325	Recreational uses including community recreation centers, gymnasiums, indoor swimming pools, tennis, racquetball, or handball courts. (NAICS 71394) Specifically excluded are health and exercise clubs, and uses listed as service uses, above.
Outdoor recreation	Y	Y	Y	Y	Y	Y	Ŷ	Y	N	N	S	106-1326	1. Active recreational activities and supporting services including but not limited to: jogging, cycling, tot-lots, playing fields, playgrounds, outdoor swimming pools, and tennis courts (NAICS 7113); game preserves and shooting, trapping and fishing clubs (NAICS 71391, 71393, 71394); marinas.
													2. Passive recreational uses including but not limited to: arboretums, wildlife sanctuaries, forests, areas for hiking, nature areas, and other passive recreation-oriented parks. 3. Picnic areas, garden plots, and beaches.

	Priori	ty Area	ıs			-		Rura	l Area	s			
Land Use	U	S	CR	CS	RD	LI	IP	R	RR	RB	RC	Additional Standards (See Section)	Use Definition
Resort	L	L	N	N	N	N	Z	L	N	N	N	106-1327	Lodging that serves as a destination point for visitors, located and designed with some combination of recreational uses or natural areas, such as marinas, beaches or pools, tennis, golf, equestrian, other special recreation opportunities, and/or a variety of restaurants and shops to serve the guests. Buildings and structures in the resort shall complement the scenic and natural qualities of the location and area where it is situated.
Ecotourism	N	N	N	N	N	N	Z	L	L	L	S	106-1328	Organized, educational and mainly outdoor recreation with or without lodging, which invites participants to learn about and promote ecological preservation, conservation and sustainability. This use shall include at least two of the following characteristics:
													1. Located near or within a wilderness setting, park or protected area;
													2. Interpretive educational program with or without guides;
									l				3. Outdoor activities; or
				l									4. Cultural experiences.
Golf course	L	L	L	L	N	N	N	L	N	N	N	106-1329	Regulation and par 3 golf courses and associated amenities having nine or more holes. A driving range may be an ancillary use to the operation. (NAICS 71391)
Miniature golf course	L	L	L	L	N	N	N	N	N	N	N	106-1330	Putting courses installed on artificial surfaces, practice facilities that are driving ranges, or which have several practice holes or putting areas. (NAICS 71399)
Recreational equipment rental	L	L	L	L	N	N	N	N	N	L	N	106-1331	Establishments primarily engaged in renting recreational equipment, such as bicycles, canoes, motorcycles, skis, sailboats, beach chairs, and beach umbrellas (NAICS 532292)

L = Limited use

S = Special use N = Prohibited use

LC - Permitted use only in residential community use option-TND = Permitted use only in traditional neighborhood development.

Community preservation district - Please refer to the CP area standards in appendix E to this chapter.

ARTICLE VI. OPEN SPACE AND DENSITY, LOT AND BUILDING INTENSITY, BUFFERYARDS AND LANDSCAPING, EXTERIOR STORAGE AND ILLUMINATION

TABLE 106-1526. OPEN SPACE AND DENSITY STANDARDS

		Der	isity	Floor A	rea Ratio			
Zoning District and Development Type	Min. OSR or LSR	Max. Gross	Max. Net	Max. Gross	Max. Net	Sewer	ARDR Reqd.	Min. Site Area
Resource Conservation (RC)					·			
Single-family	0.50	0.09	0.18	N.A.	N.A.	OS	N	10 ac.
Single-family cluster	0.85	0.10	0.80	N.A.	N.A.	os	N	50 ac.
Other permitted uses	0.95	N.A.	N.A.	0.02	0.34	OS	N	50 ac.
Rural (R)								
Farmstead	0.00	0.02	0.02	N.A.	N.A.	OS	N	50 ac.
Single-family subdivision	0.40	0.34	1.06	N.A.	N.A.	OS	N	6 ac.
Single-family cluster	0.70	0.40	1.58	N.A.	N.A.	os	N	10 ac.
Planned	0.75	0.45	2.20	N.A.	N.A.	CS	N	20 ac.
Community, small	0.80	0.51	2.59	N.A.	N.A.	CS	N	200 ac.
Community, medium	0.80	0.57	3.13	N.A.	N.A.	CS	N	800 ac.
Manufactured home community	0.40	1.00	1.66	N.A.	N.A.	CS	N	10 ac. Max. 30 ac.
Other permitted uses	0.85	N.A.	N.A.	0.07	0.46	OS	N	*
Rural Residential (RR)			<u> </u>		<u> </u>		1	
Single-family	0.20	1.2	2.0	N.A.	N.A.	OS	N	0.5 ac.
Other permitted uses	0.20	1.2	2.0	0.25	0.25	OS	N	0.5 ac.
Rural Business (RB)	0.20				1 0.2			1 0.0 -0.0
Single-family	0.20	1.2	2.0	N.A.	N.A.	os	N	0.5 ac.
Commercial uses	0.50	N.A.	N.A.	0.10	0.29	OS	N	1.0 ac.
Other uses	0.50	N.A.	N.A.	0.10	0.29	OS	N	2.0 ac.
Rural - River Quality (RQ) Overlay (pending r			i iv.n.	0.10	0.27	0.5	1.5	2.0 ac.
Farmstead	0.00	0.02	0.0	N.A.	N.A.	OS	N	50 ac.
	0.50	0.02	1.06	N.A.	N.A.	OS	N	30 ac.
Single-family	0.30	0.30	2.20	N.A.		CS	N	
Single-family cluster					N.A.			10 ac.
Planned	0.80	0.45	2.59	N.A.	N.A.	CS	N	30 ac.
Community, small	0.85	0.51	4.10	N.A.	N.A.	CS	N	200 ac.
Community, medium	0.85	0.57	4.80	N.A.	N.A.	CS	N	800 ac.
Other permitted uses	0.85	N.A.	N.A.	0.07	0.46	CS	N	10 ac.
Community Preservation (CP) Standards, see A	ppendix E							
Suburban (S) Priority	1 22		1 200 7					
Single-family	0.20	2.00	3.00	N.A.	N.A.	P	Y	21,780 sf
Single-family cluster	0.35	2.60	3.60	N.A.	N.A.	P	Y	5 ac.
Planned	0.40	2.60	4.00	N.A.	N.A.	P	Y	5 ac.
Traditional Neighborhood Development	0.35	3.00	4.50	<u>N.A,</u>	<u>N.A.</u>	<u> P</u>	Y	40 ac.
Community, large	0.45	3.00	4.50	N.A.	N.A.	P	¥	200 ac.
Multifamily	0.40	5.0	10.0	N.A.	N.A.	P	Y	5 ac.
Manufactured home community	0.40	4.00	7.00	N.A.	N.A.	Р	Y	2 ac. Max. 20 ac.
Institutional residential	0.00	7.1 rms.	17.7 rms.	N.A.	N.A.	P	N	5 ac.
Other permitted uses	0.60	N.A.	N.A.	0.18	0.46	P	N	2 ac.
Suburban - River Quality (S-RQ) (pending reco	ommendations)							
Single-family	0.30	1.34	2.18	N.A.	N.A.	P	Y	32,670 sf
Single-family cluster	0.45	1.54	2.86	N.A.	N.A.	P	Y	2 ac.
Planned	0.50	2.01	4.50	N.A.	N.A.	P	_ Y	25 ac.
Community, large	0.55	2.51	7.00	N.A.	N.A.	p	¥	200 ac.
Manufactured home community	0.70	2.00	6.66	N.A.	N.A.	P	Y	10 ac.
Institutional residential	0.60	8 rms.	20.0	N.A.	N.A.	P	N	2 ac.
Other permitted uses	0.60	N.A.	N.A.	0.18	0.46	P	N	3 ac.
Urban (U)	-							
Single-family	0.12	2.60	2.93	N.A.	N.A.	P	Y	32,670 sf
Single-family cluster	0.40	3.50	6.00	N.A.	N.A.	P	Y	2 ac.
						P		
Planned	0.20	3.50	6.00	N.A.	N.A.	1 1	Y	5 ac.

		Den	sity	Floor A	rea Ratio			
Zoning District and Development Type	Min. OSR	Max.	Max. Net	Max.	Max. Net	Sewer	ARDR	Min. Site
	or LSR	Gross		_ Gross	,		Reqd.	Area
Community, small	0.20	4.50	6.10	N.A.	N.A.	₽	¥	20 ac.
			sity		rea Ratio			
Zoning District and Development Type	Min. OSR	Max.	Max. Net	Max.	Max. Net	Sewer	ARDR	Min. Site
	or LSR	Gross		Gross			Reqd.	Area
Community, medium	0.20	4.50	6.10	N.A.	N.A.	₽	¥	100 ac.
Community, large	0.20	5.20	7.40	N.A.	N.A.	þ	¥	200 ac.
Manufactured home community	0.40	4.00	7.00	N.A.	N.A.	P	Y	2 ac.
			2.00				<u> </u>	Max. 20 ac.
Multifamily	0.25	15.00	24.00	N.A.	N.A.	P	Y	215 ac.
Institutional residential	0.40	12.00	20.00	N.A.	N.A.	P	N	4 ac.
Other permitted uses	0.40	N.A.	N.A.	0.28	0.46	P	N	4 ac.
Urban - River Quality (U-RQ) (pending recomm		0.40	2.66	31.4			1 1.	01.000.0
Single-family	0.20	2.60	3.66	N.A.	N.A.	P	Y	21,780 sf
Planned	0.30	3.00	5.68	N.A.	N.A.	P	Y	10 ac.
Community, medium	0.30	4.95	8.00	N.A.	N.A.	P	¥	200 ac.
Community, large	0.30	5.72	8.50	N.A.	N.A.	þ	¥	500 ac.
Multifamily	0.30	17.34	24.00	N.A.	N.A.	P	Y	2 ac.
Institutional residential	0.50	13.5	27	N.A.	N.A.	P	N	4 ac.
Other permitted uses	0.50	N.A.	N.A.	0.23	0.46	P	N	4 ac.
Commercial Suburban (CS)	T 0.45	2.20	4.50	NT 4	21.4	n	1 1/	1 1 10
Planned	0.45	2.28	4.50	N.A.	N.A.	P	Y	110 ac.
Multifamily	0.50	8.30	18.73	N.A.	N.A.	P	Y	15 ac.
Offices	0.50	N.A.	N.A.	0.26	0.53	P	N	0.5 ac.
Retail	0.45	N.A.	N.A.	0.18	0.34	P	N	l ac.
Other commercial uses	0.50	N.A.	N.A.	0.18	0.37	P P	N	l ac.
Other permitted uses	0.50	N.A.	N.A.	0.23	0.46	<u> </u>	I N	2 ac.
Commercial Regional (CR)	0.26	N 4	l NA	0.50	0.00	n n	l M	0.5
Offices	0.35	N.A.	N.A.	0.50	0.82	P	N N	0.5 ac.
Retail	0.20	N.A.	N.A. N.A.	0.31	0.39	P	N	1 ac.
Other commercial uses	0.20	N.A. N.A.	N.A.	0.37 1.00	0.47 1.40	P	N	1 ac. 2 ac.
Mixed uses	0.20	N.A.	N.A.	0.39	0.53	P	N	
Other permitted uses Research & Development (RD)	0.23	N.A.	N.A.	0.39	1 0.33	<u> </u>	I N	l ac.
Offices, commercial lodging	0.35	N.A.	N.A.	0.34	0.54	P	N	10 ac.
Industrial	0.30	N.A.	N.A.	0.40	0.57	P	N	10 ac.
Restaurants	0.30	N.A.	N.A.	0.40	0.37	P	N	10 ac.
Other permitted uses	0.30	N.A.	N.A.	0.14	0.20	P	N	10 ac.
Light Industry (LI)	1 0.30	IN.A.	IN.A.	0.20	0.36	Г	1 18	10 ac.
Offices, commercial lodging	0.20	N.A.	N.A.	0.37	0.47	P	N	10 ac.
Restaurants	0.20	N.A.	N.A.	0.16	0.47	P	N	10 ac.
Industrial	0.15	N.A.	N.A.	0.18	0.20	P	N	10 ac.
Other permitted uses	0.13	N.A.	N.A.	0.48	0.37	P	N	20 ac.
Industrial Park (IP)		1 11/11	14.71.	1 0.50	1 0.50	1 .	1 14	
Offices, commercial lodging	0.20	N.A.	N.A.	0.37	0.47	P	N	10 ac.
Restaurants	0.15	N.A.	N.A.	0.16	0.20	P	N	10 ac.
Industrial	0.15	N.A.	N.A.	0.48	0.20	P	N	10 ac.
Other permitted uses	0.13	N.A.	N.A.	0.30	0.37	P	N	20 ac.
Depends on specific use Refer to special/limite						<u> </u>		

Depends on specific use. Refer to special/limited use standards in article V, division 2 (sections 106-1126--106-1425.) (Ord. No. 99-12, § 1 (div. 04.100), 4-26-1999; Ord. No. 2001-29, 12-10-2001; Ord. No. 2002-14, 4-22-2002; Ord. No. 2005/40, 11-28-2005; Ord. No. 2008/8, 2-25-2008)

TABLE 106-1556. LOT AND BUILDING* STANDARDS

	Minimum	Maximum										
Zoning District and Development Type	Lot Area (ac./sq. ft.)	Lot Width (feet)	Street Yard (feet)	Side Yard (feet)	Rear Yard (feet)	Height (feet)***						
Resource Conservation (RC)												
Single-family	5 ac.	300	50	50	100	35						
Single-family cluster	1 ac.	150	50	18	75	35						
Other permitted uses	10 ac.	400	100	50	100	35						
Rural (R)												
Farmstead	50 ac.	600	50	50	50	50						
Single-family	l ac.	150	50	18	50	35						
Single-family cluster	21,780 sq. ft.	100	35	12	50	35						
Planned	See table 106-2406											
Community, small	See table 106-2406											
Community, medium	See table 106-24	See table 106-2406										
Manufactured home community	See section 106-2	2409										
Other permitted uses	**	400	100	50	100	35						
Rural Residential (RR)												
Single-family	21,780 sq. ft.	100	35	12	50	35						
Other permitted uses	21,780 sq. ft.	100	50	18	50	35						
Rural Business (RB)	-		,			•						
Single-family	21,780 sq. ft.	100	35	12	50	35						
Commercial uses	0.5 ac.	100	25	7/20	20	35						
Other permitted uses	2 ac.	200	25	7/20	30	35						
Rural - River Quality (RQ) Overlay (po	ending recommenda	tions)		•		1						
Farmstead	50 ac.	600	50	50	50	50						
Single-family	l ac.	150	50	18	75	35						
Single-family cluster	14,520 sq. ft.	85	35	10	40	35						
Planned	See table 106-24	06										
Community, small	See table 106-24											
Community, medium	See table 106-24	96			, .							
Other permitted uses	10 ac.	400	100	30	100	40						
Community Preservation (CP) Standar	ds, see Appendix E					•						
Suburban (S) Priority												
Single-family	10,780 sq. ft.	70	35	12	50	35						
Single-family cluster	8,000 sq. ft.	50	30	10	40	35						
Planned	See table 106-24	06		<u> </u>		<u> </u>						
Community, Large	See table 106-24											
Traditional Neighborhood												
Development												
Multifamily	See table 106-24	06										
Manufactured home community Institutional residential	See table 106-24 5 ac.	300	75	40	75	32						
Other permitted uses	2 ac.	280	100	40	100	32						
Suburban - River Quality (S-RQ) (pend			100	1 40	100	32						
	14,520 sq. ft.	85	35	10	40	35						
Single-family Single-family cluster		80	35	6/15	35							
Planned	10,780 sq. ft. See table 106-24			1 0/13	33	35						
	See table 106-24			 								
Community, large												
Manufactured home community	See section 106-		75	1 40	7.5	33						
Institutional residential	5 ac.	300	75	40	75	32						
Other permitted uses	3 ac.	200	40	15	25	40						
Urban (U)	0.000 0	- E0	25	(1)5	35	75						
Single-family	8,000 sq. ft.	50	35	6/15	35	35						
Single-family cluster	5,000 sq. ft.	50	50	6/15	35	35						
Planned	See table 106-24	VO										

-	Minimum	Maximum												
Zoning District and Development	Lot Area	Height												
Type	(ac./sq. ft.)	1 1												
Community, Small	(ac./sq. ft.) (feet) (fe													
Traditional Neighborhood		· · · · · · · · · · · · · · · · · · ·												
Development														
Community, medium	See table 106-240	96												
Community, large	See table 106-240	96	-	<u> </u>										
Manufactured home community	See section 106-2	2409												
Multifamily	See table 106-240	06												
Institutional residential	4 ac.	300	50	25	50	35								
Other permitted uses	4 ac. 300 50 25 50													
Urban - River Quality (U-RQ) (pending	recommendations)	·												
Single-family	8,500 sq. ft.	75	25	12	30	35								
Planned	See table 106-240													
Community, medium	See table-106-246													
Community, large	See table 106-240					<u>-</u>								
Multifamily				1										
Institutional residential	4 ac.	300	50	25	50	35								
Other permitted uses	4 ac.	300	50	25	50	35								
Commercial Suburban (CS)				1										
Planned	See table 106-240	06												
Multifamily	See table 106-24													
Offices	0.5 ac.	100	25	None	20	35								
Retail	l ac.	150	25	None	20	35								
Other commercial uses	l ac.	150	25	None	20	35								
Other permitted uses	2 ac.	200	25	None	20	35								
Commercial Regional (CR)	2 40.	200		1 None										
Offices	0.5 ac.	150	25	20	20	40								
Retail	21,780 sq. ft.	150	25	20	20	40								
Other commercial uses	21,780 sq. ft.	150	25	20	20	35								
Mixed uses	2 ac.	200	25	20	20	40								
Other permitted uses	l ac.	150	25	20	20	35								
Zoning District and Development Type	Lot Area	Lot Width	Street Yard	Side Yard	Rear Yard	Height								
Zonnig District and Development Type	(ac./sq. ft.)	(feet)	(feet)	(feet)	(feet)	(feet)***								
Zoning District and Development Type	Lot Area	Lot Width	Street Yard	Side Yard	Rear Yard	Height								
Zoning District and Development Type	(ac./sq. ft.)	(feet)	(feet)	(feet)	(feet)	(feet)***								
Research & Development (RD)	(40.541.11)	(1001)	1 (1001)	(.000)	1 (1000)	(.00.)								
Offices, commercial lodging	l ac.	150	40	20	20	55								
Industrial	l ac.	150	40	20	20	120*								
Restaurants	l ac.	150	40	20	20	30								
Other permitted uses	l ac.	150	40	20	20	40								
Light Industry (LI)	1 40.	130	1 70		20	1								
Offices, commercial lodging	20,000 sq. ft.	100	40	20	20	55								
Restaurants	20,000 sq. ft.	100	40	20	20	30								
Industrial	20,000 sq. ft.	100	40	20	20	60								
Other permitted uses	20,000 sq. ft.	100	40	20	20	40								
Industrial Park (IP)	20,000 34. 11.	100	1 40			1 40								
Offices, commercial lodging	20,000 sq. ft.	100	40	20	20	55								
Restaurants	20,000 sq. ft.	100	40	20	20	30								
Industrial	20,000 sq. ft.	100	40	20	20	120*								
Other permitted uses	20,000 sq. ft.	100	40	20	20	40								
* Buildings must be in conformance wit						1 70								

^{**}Depends on specific use. Refer to special/limited use standards in article V, division 2 (sections 106-1126 through 106-1425.)

***All structures that are 150 feet or higher must be in conformance with subsection 106-1363(a)(4).

TABLE 106-1617. BUFFERYARD AND TREE

	Number of Land or Existing	lscaping Trees P	Canopy er:		Bufferyard Width (ft.) Adjoining Streets				(fl.) Bufferyard Width (fl.) Adjoining District*													
Zoning District & Development Type	Lot	Acre Open Space	Parking Spaces	Street Tree Spacing Per Feet of ROW	Arterial		Local	RC	RQ	RB	RR	R	S	U	СР	CS	CR	RD	LI	IP	М	
Resource Conservation (RC)			,																			
Single-family	••	8		50	N.A.	N.A.	50		100													
Single-family cluster	2/du	8	1/10																			
Other permitted uses	5/ac.	8	1/10	40	N.A.	N.A.	50		100				••									
Rural (R)																						
Farmstead		••		50				T	100											T		
Single-family					50	50			100		25	25				25	25	25	25	25	50	
Single-family cluster	2/du	5	1/10		100	100	50		100		25	25	25	25	25	25	25	25	25	25	50	
Planned	1/du	5	1/10					1	100	50	50	50	50	50	50	50	50	50	50	50	100	
Community, small	1/du	5	1/10		250	250	50	 	100	250	300	250	200	300	300	300	300	300	300	300	300	
Community, medium	1/du	5	1/10				1		100	250	300	250	200	300	300	300	300	300	300	300	300	
Man. home comm.	Sec § 106- 2409	1/10		100	100	50		100		50	50	50	50	50	50	50	50	50	50	50	100	
Other permitted uses	5/ac	4	1/10		100	100	50	1	100	50	50	50	50	50	50	50	50	50	50	50	100	
Rural Residential (RR)		L	<u> </u>	L		<u> </u>		<u> </u>														
Single-family		0		50	50	50	50		100					••							50	
Other permitted uses	3/ac	4	1/10		100	100	50	1	100	25		25			25						50	
Rural Business (RB)					<u> </u>	-	<u> </u>	·			'							-	*			
Single-family	T			N.A.	50	50		T	100		25	25				25	25	25	25	25	50	
Commercial uses	6/ac.	8	1/10	50	50	50	20	100	150	10	50	50			25							
Other permitted uses	6/ac.	8	1/10	50	50	50	20	100	150	10	50	50			25							
Suburban (S)	•											·		•				•	•			
Single-family	2/du	5	None	50	50	50	T					25	••								50	
Single-family cluster	1/du	5	1/10		100	50	25					50	25	Ì	25		25		25	25		
Planned	1/du	5	1/10		100	50	50				1	100	50		50							
Traditional Neighborhood Development							=			=	<u>25</u>			<u>25</u>	<u>25</u>	<u>25</u>	<u>25</u>	=	<u>50</u>	<u>50</u>		
Community, large	1/du	5	1/10		100	100	50						100		100			100	100	100	100	
Multifamily	25/ac	5	1/10		100	100	50									<u> </u>		50	100	100	50	
Man. home comm.	Sec § 106- 2409	1/10		100	100	50	1								†			50	100	100	50	
Institutional residential	6/ac	8	1/10		100	100	50						50		50			50	50	50	50	
Other permitted uses	6/ac	8	1/10		100	100	50				 			<u> </u>	<u> </u>	<u> </u>						
Urban (U)	<u> </u>			<u> </u>	•	<u> </u>		_					-		<u> </u>	•						
Single-family	1/du	5	1/10	50	50	50			100			100									50	
Single-family cluster								İ					50									
Planned											25		100	25	25				25	25	100	
Traditional Neighborhood							=			=	<u>25</u>			<u>25</u>	<u>25</u>	<u>25</u>	<u>25</u>	=	<u>50</u>	<u>50</u>		
Development			 	 	100	75	 	├	 	 	25	——		25	25	26	25	├	50	50	ļ	
Community, medium			-		100	75	ļ -	 	 	-	25	<u> </u>		25	25	25	25		9€	50	 	
Community, large	C 8 104 2400		 	26	50	25	-	 		-	├─	-		├	├			 	<u> </u>	├		
Man. home comm.	See § 106- 2409		1	75	טכן	23	<u> </u>		L	T	<u> </u>	<u> </u>		<u> </u>	L	<u> </u>	L	<u> </u>	L	<u> </u>	L	

	Number of Landscaping Canopy or Existing Trees Per:					Bufferyard Width (ft.) Adjoining Streets																	
Zoning District & Development Type	Lot	Acre Open Space	Parking Spaces	Street Tree Spacing Per Feet of ROW	Arterial	Collector	Local	RC	RQ	RB	RR	R	S	U	CP	CS	CR	RD	LI	IP	М		
Multifamily	25/ac	5									50			50	50	25	25	••					
Institutional residential	6/ac				50						25			25	25								
Other permitted uses											50										50		
Community Preservation (CP)		pendix E																					
Commercial Suburban (CS) D		,	Y			 	·	,		,		,	,		,								
Planned	1/du	8	1/10	50	50	50	20		150		<u> </u>										$oldsymbol{ol}}}}}}}}}}}}}}}}}$		
Multifamily	3/du		ļ											25	100	**							
Offices	6/ac				<u>.</u>		<u> </u>			ļ <u></u>	ļ	ļ			ļ								
Retail									<u> </u>		ļ			<u> </u>	ļ		<u> </u>			<u> </u>	↓		
Other commercial											<u> </u>	<u> </u>			<u> </u>	<u>.</u>	<u> </u>		ļ	<u> </u>	ļ		
Other permitted uses			,				i]		ł						
Commercial Regional (CR)															<u> </u>								
Offices/commercial lodging	8/ac	6	1/10	50	50	50	50		200		100	100	100	50	100	30		30		25			
Retail																							
Other commercial uses			-				ļ				ļ												
Other permitted uses																							
Research and Development (R	D)							•	•			•			•	•	-		•		-		
Offices/commercial lodging/research	10/ac	10	1/10	40	100	100	50		300		100	100	100	50	100		50	50			T		
Industrial						<u> </u>			<u> </u>						-					<u> </u>			
Restaurants			<u> </u>						<u> </u>														
Other permitted uses						•								_					<u> </u>		1		
Light Industry (L1)								-											•		-		
Offices/commercial lodging	4/ac	4	1/10	50	50	50	25		300		100	100	100	50	100	50	25	50]		
Restaurants																			ĺ				
Industrial	,																						
Other permitted uses																							
Industrial Park (IP)							•																
Offices/commercial lodging	4/ac	4	1/10	50	50	50	25		300		100	100	100	100	100	50	25	50					
Restaurants			-																				
Industrial																							
Other permitted uses																							