

## COUNTY COUNCIL OF BEAUFORT COUNTY

ADMINISTRATION BUILDING

BEAUFORT COUNTY GOVERNMENT ROBERT SMALLS COMPLEX

100 RIBAUT ROAD

POST OFFICE DRAWER 1228

BEAUFORT, SOUTH CAROLINA 29901-1228

TELEPHONE: (843) 255-2180

CHAIRMAN

www.bcgov.net INTERIM COUNTY ADMINISTRATOR

D. PAUL SOMMERVILLE VICE CHAIRMAN

STEWART H. RODMAN

CONNIE L. SCHROYER CLERK TO COUNCIL

JOHN L. WEAVER

COUNCIL MEMBERS

MICHAEL E. COVERT GERALD DAWSON BRIAN E. FLEWELLING YORK GLOVER, SR. CHRIS HERVOCHON ALICE G. HOWARD MARK LAWSON LAWRENCE P. MCELYNN JOSEPH F. PASSIMENT, JR.

**AGENDA** NATURAL RESOURCES COMMITTEE Tuesday, January 22, 2019 2:00 p.m.

Executive Conference Room, Administration Building Beaufort County Government Robert Smalls Complex 100 Ribaut Road, Beaufort

Committee Members: Alice Howard, Chairman Gerald Dawson, Vice Chairman Michael Covert York Glover Chris Hervochon

Staff Support:

Eric Greenway, Community Development Director Ebony Sanders, Interim Assessor Eric Larson, Division Director Environmental Engineering Dan Morgan, Mapping & Applications Director

- 1. CALL TO ORDER 2:00 p.m.
- 2. APPROVAL OF AGENDA
- 3. CITIZEN COMMENTS
- 4. UPDATES Eric Greenway
  - A. Previous Planning Commission Meeting
  - B. Previous Southern Lowcountry Regional Planning Board (SOLOCO) Meeting
- 5. PASSIVE PARK BOND FUNDING RESOLUTION Stefanie Nagid (backup)
- 6. NORTHERN BEAUFORT COUNTY MAP AMENDMENT (ZONING CHANGE OF KATY CIRCLE) *Melissa Peagler* (backup)
- 7. SOUTHERN BEAUFORT COUNTY MAP AMENDMENT (ZONING CHANGE OF SAWMILL FOREST PLANNED UNIT DEVELOPMENT) – *Melissa Peagler* (backup)
- 8. SOUTHERN BEAUFORT COUNTY MAP AMENDMENT (ZONING CHANGE OF STROUP LANE AREA) – *Robert Merchant* (backup)
- 9. LADY'S ISLAND PLAN 2018 Robert Merchant (backup)
- 10. DISCUSSION / REGULATION OF SHORT TERM RENTALS Chris Inglese, Eric Greenway (backup)
- 11. PRESENTATION / GIS APPLICATION OF THE SLIDER APP Dan Morgan (backup)





Agenda – Natural Resources Committee January 22, 2019 Page 2

## 12. CONSIDERATION OF APPOINTMENTS AND REAPPOINTMENTS (backup)

- A. Design Review Board / (1) reappointment
- B. Historic Preservation Review Board / (2) vacancies, (2) reappointments
- C. Planning Commission / (2) reappointments
- D. Rural and Critical Lands Preservation Board / (2) vacancies, (6) reappointments
- E. Southern Beaufort County Corridor Beautification Board / (1) vacancy
- F. Stormwater Management Utility Board / (1) vacancy
- G. Zoning Board of Appeals / (1) vacancy, (1) reappointment

## 13. ADJOURNMENT

2018-2019 Strategic Plan Committee Assignments
Regional Stormwater Management
Comprehensive Impact Fees Update
Affordable Housing Strategy and Actions
County Stormwater Management Program



## BEAUFORT COUNTY COUNCIL

## **Agenda Item Summary**

	-		•
Item	- 1 B	11	10.
		ш	10.

Passive Park Bond Funding Resolution

#### Council Committee:

Natural Resources

## Meeting Date:

January 22, 2019

### Committee Presenter (Name and Title):

Stefanie Nagid, Passive Parks Manager

## Issues for Consideration:

Council to consider a formal dedication of funding towards passive park improvement projects from the Rural and Critical Lands Preservation bond funding. The attached project list provides a 5-year park improvement vision based on priorities set forth in the Passive Parks Public Use Work Plan as adopted by Resolution in October 2018. All Tier 1 and Tier 2 priority projects, and up to 6 Tier 3 projects, could be completed with this dedicated funding request.

#### Points to Consider:

1) The 2012, 2014, and 2018 bonds state that an amount "not to exceed 20%" of those respective bond totals may be used to improve existing and newly acquired lands. 2) Dedication of funding will allow for more efficient planning on both the acquisition and park improvement sides of the Program. 3) Dedication of funding will reduce/remove competitive conflicts between the acquisition and park improvement sides of the Program. 4) A firm budget allows both sides of the Program to have a clear vision for project goals.

## Funding & Liability Factors:

20% of each of the three bonds totals \$14 million, some of which has already been expensed and is under current contract.

## Council Options:

1) Approve the resolution. 2) Do not approve the resolution.

## Recommendation:

Approve the Resolution to Support the Passive Parks Program and recommend to County Council for the February 11, 2019 agenda.

## **RESOLUTION 2019/\_\_**

## A RESOLUTION TO SUPPORT THE PASSIVE PARKS PROGRAM

**WHEREAS** Beaufort County has been a frontrunner among local governments in land preservation since 1999 with the creation of the Rural and Critical Land Preservation Program, and;

**WHEREAS** the 2012, 2014, and 2018 Land Preservation Bond referenda passed with 62%, 73%, and 70% approval, respectively, by the citizens of Beaufort County, and;

**WHEREAS** the 2012, 2014, and 2018 Land Preservation Bond referenda state that an amount not to exceed 20% of the funds may be used to improve existing and newly acquired open space and natural areas protected under the Program, and;

**WHEREAS** Beaufort County has acquired over 11,700 acres of fee-simple properties with Land Preservation funding, and anticipates acquiring additional fee-simple properties with Land Preservation funding, and;

**WHEREAS** Beaufort County understands and recognizes the benefits of open space and passive recreation on community health and vibrancy, tourism, education, and quality of life for its citizens, and;

**WHEREAS** Beaufort County believes and supports that the preserved lands should be publically accessible with passive recreation improvements, and;

**WHEREAS** Beaufort County adopted the Passive Parks Public Use Work Plan (Resolution 2018/22) on October 22, 2018, and the Passive Parks Ordinance (2018/53) on December 10, 2018.

NOW THEREFORE, BE IT RESOLVED, THAT THE COUNTY COUNCIL OF BEAUFORT COUNTY, SOUTH CAROLINA provides \$14 million from the Land Preservation Bond funding towards the Passive Parks Program for the implementation of passive recreation on County fee-simple owned Rural and Critical Preservation lands.

Adopted this day of	, 2019.
	COUNTY COUNCIL OF BEAUFORT COUNTY
APPROVED AS TO FORM:	BY:Stewart Rodman, Chairman
Thomas J. Keaveny, II, Esquire Beaufort County Attorney	
ATTEST:	
Connie Schroyer, Clerk to Council	

## Passive Park Project List Version: 1/14/19

Park Project	<b>Priority Tier</b>	Amount	FY	Туре	Stage	Subtotal
Factory Creek	N/A	\$29,050	2014	Planning	Expensed	
Duncan Farms	N/A	\$51,268	2015	Planning	Expensed	
Fort Fremont	1	\$102,070	2014-2018	Planning	Expensed	
Crystal Lake	1	\$1,285,937	2014-2018	Planning/Construction (I/II)	Expensed	
Okatie Reg Preserve	3	\$16,710	2018-2019	Planning	Expensed	\$1,485,035
Crystal Lake	1	\$25,000	2018-2019	Planning (III)	Contracted	
Widgeon Point	1	\$37,200	2018-2019	Planning	Contracted	
Fort Fremont	1	\$1,135,000	2018-2020	Construction	Contracted	
Mitchelville	1	\$250,000	2018-2020	Planning	Contracted	
Whitehall	2	\$250,000	2019-2020	Planning/Construction	Contracted	\$1,697,200
Crystal Lake	1	\$1,000,000	2019-2020	Construction (III)	Bidding	
Widgeon Point	1	\$1,000,000	2019-2020	Construction	Bidding	\$2,000,000
Fort Fremont	1	\$750,000	2019-2021	Safety/Security Measures	Upcoming	
Mobley	1	\$1,100,000	2019-2021	Planning/Construction	Upcoming	
Fort Frederick	2	\$500,000	2019-2021	Planning/Construction	Upcoming	
Mitchelville	1	\$575,000	2020-2022	Construction	Upcoming	
Okatie Marsh/Olsen	2	\$1,100,000	2020-2023	Planning/Construction	Upcoming	\$4,025,000
Station Creek	3	\$1,000,000		Planning/Construction	Future	
Stoney Preserve	3	\$400,000		Planning/Construction	Future	
Jenkins Creek	3	\$200,000		Planning/Construction	Future	
Ford Shell Ring	3	\$200,000		Planning/Construction	Future	
Pinckney Point	3	\$1,500,000		Planning/Construction	Future	
Okatie River	3	\$1,500,000		Planning/Construction	Future	\$4,800,000

TOTAL FUNDING

\$14,007,235



## BEAUFORT COUNTY COUNCIL

## **Agenda Item Summary**

NORTHERN BEAUFORT COUNTY MAP AMENDMENT-T3 NEIGHBORHOOD TO T4 HAMLET CENTER OPEN

Council Committee:
NATURAL RESOURCES
Meeting Date:
January 22, 2019
Committee Presenter (Name and Title):
*
MELISSA PEAGLER, COMMUNITY DEVELOPMENT LONG-RANGE PLANNER
Issues for Consideration:
(PARCELS R200 015 000 0310 0000, R200 015 000 0308 0000, R200 015 000 302A 0000). THE PROPERTIES ARE LOCATED AT 5, 7, AND 9 KATY CIRCLE ON LADY'S ISLAND; APPLICANT: THOMAS KOLEN. The applicant is proposing to change the zoning of the parcel from T3 Neighborhood to T4 Hamlet Center Open.
Points to Consider:
Beaufort County Planning Commission felt the rezoning would add to traffic congestion and change the personality of the neighborhood. The proposed Lady's Island plan recommends careful consideration of any increase in density and traffic, the change in zoning could result in those increases.
Beaufort County Planning Commission felt the rezoning would add to traffic congestion and change the personality of the neighborhood. The proposed Lady's Island plan recommends careful consideration of any increase in density and traffic, the change in zoning could result in those increases.
Beaufort County Planning Commission felt the rezoning would add to traffic congestion and change the personality of the neighborhood. The proposed Lady's Island plan recommends careful consideration of any increase in density and traffic, the change in zoning could result in those
Beaufort County Planning Commission felt the rezoning would add to traffic congestion and change the personality of the neighborhood. The proposed Lady's Island plan recommends careful consideration of any increase in density and traffic, the change in zoning could result in those increases.
Beaufort County Planning Commission felt the rezoning would add to traffic congestion and change the personality of the neighborhood. The proposed Lady's Island plan recommends careful consideration of any increase in density and traffic, the change in zoning could result in those increases.  Funding & Liability Factors:  None
Beaufort County Planning Commission felt the rezoning would add to traffic congestion and change the personality of the neighborhood. The proposed Lady's Island plan recommends careful consideration of any increase in density and traffic, the change in zoning could result in those increases.  Funding & Liability Factors:
Beaufort County Planning Commission felt the rezoning would add to traffic congestion and change the personality of the neighborhood. The proposed Lady's Island plan recommends careful consideration of any increase in density and traffic, the change in zoning could result in those increases.  Funding & Liability Factors:  None

Recommendation:

Item Title:

Staff recommends denial of this rezoning. The requested zoning could allow potential traffic and density increases that could result in negative impacts on the residential neighborhood and street. The proposed Lady's Island plan recommends careful consideration of any increase in density and traffic, the change in zoning could result in those increases.



## PLANNING DIVISION MEMORANDUM

**TO:** Beaufort County Planning Commission **FROM:** Melissa Peagler, Long Range Planner

**DATE:** December 20, 2018

SUBJECT: Proposed Beaufort County Community Development Code (CDC) Zoning

Map Amendment/Rezoning Request for approximately 2 acres at 5, 7, and 9 Katy Circle (R200 15 000 0310, R200 15 000 0308, and R200 015 000 302A)

from T3N- Neighborhood to T4 - Hamlet Center Open

### **STAFF REPORT:**

A. BACKGROUND:

**Case No.** ZMA-2018 - 16

**Owner/Applicant/Agent:** Thomas Kolen

**Property Location:** 5, 7 and 9 Katy Circle

**District/Map/Parcel:** R200 15 000 0310, R200, 15 000 0308, and R200 015 000

302A

**Property Size:** 2 acres approximately

**Current Future Land Use** 

**Designation:** Neighborhood / Mixed Use

**Proposed Future Land Use** 

**Designation:** 

**Current Zoning District:** T3 -Neighborhood

**Proposed Zoning District:** T4 – Hamlet Center Open

## B. SUMMARY OF REQUEST

The subject property consists of 2 acres located on Katy Circle Drive in on Lady's Island. Currently a residential structure is located on the property. Historically, the property had a light industrial use of a welding shop located on the property. The property is zoned T3-Neighborhood. The property owner intends to clean the property up and restore a user friendly environment with the option to extend the commercial uses from the adjacent T4-Hamlet Center to potential development.

- **C. ZONING MAP AMENDMENT ANALYSIS:** Section 7.3.40 of the Community Development Code (CDC) states that a zoning map amendment may be approved if the proposed amendment:
  - 1. Is consistent with and furthers the goals and policies of the Comprehensive Plan and the purposes of this Development Code: The proposed rezoning is consistent with the goals and policies of the Comprehensive Plan. The Land Use chapter designates the future land use of the property as Neighborhood –Mixed Use. The T4-Hamlet Center Open is a consistent zone with that proposed use. The proposed Lady's Island Plan identifies the area as Village Edge resulting in the T4-Hamlet Center Open as an acceptable zone. The Lady's Island Plan places additional focus on managing future growth. Any rezoning that could result in dense residential or commercial growth is recommended to be carefully considered by the Lady's Island Community Preservation Committee.
  - 2. **Is not in conflict with any provision of this Development Code, or the Code of Ordinances:** The proposed rezoning is not in conflict with the CDC or Code of Ordinances.
  - 3. Addresses a demonstrated community need: Based on the recent support of the Lady's Island Plan to effective manage growth, the rezoning to T4 HCO, a mixed use district, could potentially result in a commercial use, light industrial or dense residential development.
  - 4. **Is required by changing conditions:** The neighborhood has an older housing stock that is currently in transition of being remodeled or replaced.
  - 5. Is compatible with existing and proposed uses surrounding the land subject to the application, and is the appropriate zone and uses for the land. The proposed rezoning is adjacent to existing T4-Hamlet Center Open property but is accessed through Katy Circle which zoned T3 Neighborhood. Katy Circle currently consists of only single-family homes.
  - 6. Would not adversely impact nearby lands. It is unclear if this zoning would adversely impact or improve the property. Cleaning up and renovation of the current structure would improve the structure and some of the additional commercial uses that the T4-HCO zone would allow could be beneficial to the neighborhood. The current zoning would maintain the integrity of the neighborhood hood as residential. The road does not currently meet the required standards of some of the commercial activities that could develop under the T4-HCO zone. However, the T3N zone would also allow moderate-density multi-family development such as duplexes and mansion apartments developments which could result in a greater impact on Katy Circle than some of the potential commercial uses. T4HCO also allows higher density multi-family than what is permitted in T3N, such as apartment houses and townhouses. The rezoning of this property would not guarantee a commercial use and could result in higher residential density.
  - 7. **Would result in a logical and orderly development pattern.** The proposed rezoning would result in a logical and orderly development pattern as it is adjacent to T4-HCO.

- 8. Would not result in adverse impacts on the natural environment including, but not limited to, water, air, noise, storm water management, wildlife, vegetation, wetlands, and the natural functioning of the environment. The proposed rezoning should result in minimal impact on the natural environment. Any additional development of the property will need to be addressed through adherence to the natural resource and stormwater standards in the Community Development Code.
- 9. Would result in development that is adequately served by public facilities (e.g. streets, potable water, sewerage, storm water management, solid waste collection and disposal, schools, parks, police, and fire and emergency facilities): The proposed rezoning would not result in an increase on the public facilities or infrastructure. The rezoning is located in a part of the island where public facilities are readily available. Lady's Island is currently experiencing a higher capacity of traffic than desired. The Proposed Lady's Island Plan identifies a need to preserve transportation capacity on the bridges and the main intersection. This rezoning could potentially result in additional traffic onto Lady's Island.

### D. STAFF RECOMMENDATION

After review of the guidelines set forth in Section 7.3.40 of the Community Development Code, staff would recommend denial of this rezoning. The requested zoning could allow potential traffic and density increases that could result in negative impacts on the residential neighborhood and street. The proposed Lady's Island plan recommends careful consideration of any increase in density and traffic, the change in zoning could result in those increases.

## E. Lady's Island Community Preservation Committee

The Metropolitan Planning Commission met on December 17, 2018 and discussed the Katy Circle rezoning request. The committee voted against making a recommendation of approval for the zoning request. Those voting in favor were Pat Harvey-Palmer and Cecil Mitchell. Those voting against included Jason Hincher, Bob Simmerly, and Paul Butare.

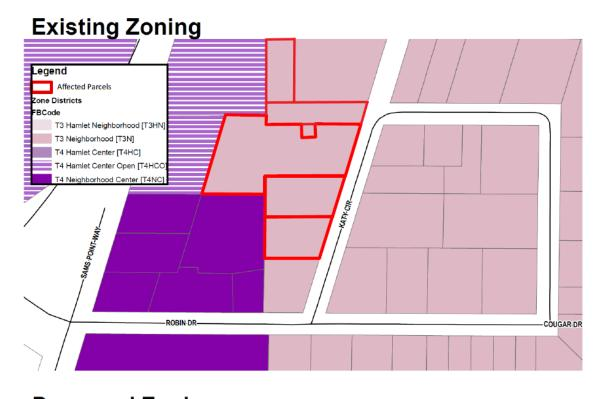
## F. METROPOLITAN PLANNING COMMISSION RECOMMENDATION

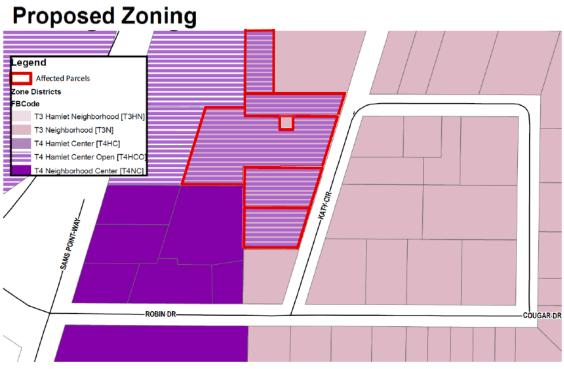
The Metropolitan Planning Commission met on December 17, 2018 and discussed the Katy Circle rezoning request. Mike Tomy motioned to recommend denial of the rezoning application. Caroline Fermin seconded. Motion failed with Mike Tomy, Caroline Fermin and Robert Semmler voting yes; and Jim Crower, Bill Harris and Judy Alling voting no. The rezoning moves forward to the Beaufort County Planning Commission with no recommendation from the Metropolitan Planning Commission.

#### **G.** ATTACHMENTS:

• Before and After Zoning Map of site

Katy Circle Rezoning T3N to T4-HCO











## BEAUFORT COUNTY, SOUTH CAROLINA ZONING MAP OR TEXT AMENDMENT / PUD MASTER PLAN CHANGE APPLICATION

TO: Beaufort County Council

	ne undersigned hereby respectfully requests that the Beaufort County Zoning/Development Standards Ordinance (DSO) be amended as described below:
1.	This is a request for a change in the (check as appropriate): ( ) PUD Master Plan Change ( ) Zoning Map Designation/Rezoning ( ) Community Development Code Text
2.	Give exact information to locate the property for which you propose a change:  Tax District Number:  Size of subject property:  APPROX 2 AC  Square Feet / Acres (circle one)  Location:  Tax Map Number:  Size of Subject property:  APPROX 2 AC  Square Feet / Acres (circle one)  OF
3.	How is this property presently zoned? (Check as appropriate)  ( ) T4NC Neighborhood Center ( ) T2RC Rural Center ( ) C3 Neighborhood Mixed Use  ( ) T4HC Hamlet Center ( ) T2RN Rural Neighborhood ( ) C4 Community Center Mixed Use  ( ) T4HCO Hamlet Center ( ) T2RNO Rural Neighborhood Open ( ) C5 Regional Center Mixed Use  ( ) T4VC Village Center ( ) T2R Rural ( ) S1 Industrial  ( ) T3N Neighborhood ( ) T1 Natural Preserve ( ) Planned Unit Development/PUD
	( ) T3HN Hamlet Neighborhood ( ) Community Preservation (name) (specify)
	What new zoning do you propose for this property? The Haulet Center Open (Under Item 9 explain the reason(s) for your rezoning request.)
5.	Do you own all of the property proposed for this zoning change? (Yes (No Only property owners or their authorized representative/agent can sign this application. If there are multiple owners, each property owner must sign an individual application and all applications must be submitted simultaneously. If a business entity is the owner, the authorized representative/agent of the business must attach: 1- a copy of the power of attorney that gives him the authority to sign for the business, and 2- a copy of the articles of incorporation that lists the names of all the owners of the business.
6.	If this request involves a proposed change in the Community Development Code text, the section(s) affected are:(Under Item 9 explain the proposed text change and reasons for the change.)
7.	Is this property subject to an Overlay District? Check those which may apply:  ( ) MCAS-AO Airport Overlay District/MCAS ( ) MD Military Overlay District  ( ) BC-AO Airport Overlay District/Beaufort County ( ) RQ River Quality Overlay District  ( ) CPO Cultural Protection ( ) TDR Transfer of Development Rights  ( ) CFV Commercial Fishing Village
	The following sections of the Community Development Code (CDC) (see attached sheets) should be addressed by the applicant and attached to this application form:  a. Division 7.3.20 and 7.3.30, Comprehensive Plan Amendments and Text Amendments.  b. Division 7.3.40, Zoning map amendments (rezoning).  c. Division 1.6.60, Planned Unit Developments (PUDs) Approved Prior to Dec. 8, 2014  d. Division 6.3, Traffic Impact Analysis (for PUDs)
	Community Development Dept.
Par	ZMA 2018 - 16  Jan. 2015 FILE NO: // Initiated by: STAFF// OWNER
TICA	. Jan. 2015 FILE NO: // Initiated by: STAFF// OWNER /

FILE NO: // Initiated by: STAFF// OWNER (Circle One)

needed): FAM PLANNING  AREA AND RESTORATION  VIRAMENT WITH THE OFFICAN  NING EXTENDED B INCh  RCLE LOTE  134 15-302 A 15-308  his application will be carefully reviewed and considered, the rests with the owner.  11-19-2018  apage 1 of 2)  Date
AREA AND RESTORENG - VIRAMENT WITH THE OFFICAN  NING EXTENDED B INCh  RCLE LOTS  134 15-302 A 15-308  his application will be carefully reviewed and considered, the rests with the owner.
VIRAMENT WITH THE OFTION  NING EXTENDED B INCh  RCLE LOTE  134 15-302 A 15-308  his application will be carefully reviewed and considered, the rests with the owner.
incle LoTs  734   15-302 A   15-308  his application will be carefully reviewed and considered, the rests with the owner.
incle LoTs  734   15-302 A   15-308  his application will be carefully reviewed and considered, the rests with the owner.
his application will be carefully reviewed and considered, the rests with the owner.
his application will be carefully reviewed and considered, the rests with the owner.
rests with the owner.
11-19-2018
page 1 of 2) Date
Telephone Number: <u>608 781 7213</u>
LANF, Loon Valley, WI 54623
Apploo com
Rankin / 843.321.2187/ rankin.jar
CAFF HAS THREE (3) WORK DAYS TO REVIEW ALL OMPLETED APPLICATIONS WILL BE REVIEWED FIRST
MMISSION SUBCOMMITTEE RESPONSIBLE FOR THE FED. MEETING SCHEDULES ARE LISTED ON THE
LETE APPLICATIONS MUST BE SUBMITTED BY NOON
EKS PRIOR FOR PLANNED UNIT DEVELOPMENTS R NON-PUD APPLICATIONS TO THE APPLICABLE
R NON-FULL AFFLICATIONS TO THE AFFLICABLE
LICANTS ARE REQUIRED TO SUBMIT FIFTEEN (15) CONSULT THE APPLICABLE STAFF PLANNER FOR
PLANNING OFFICE WILL POST A NOTICE ON THE . 7.4.50 OF THE COMMUNITY DEVELOPMENT CODE.
(843) 255-2140 FOR EXACT <u>APPLICATION FEES</u> .
Date Posting Notice Issued:
Application Fee Amount Received:
Receipt No. for Application Fee:

## 5, 7 & 9 Katy Circle Rezoning Request



- Approximately 2 acres
- Adjacent to existing T4-HCO
- Requesting a mixed use zone in order to expand opportunities for commercial development
- Lady's Island Preservation Committee recommended denial
- Metro Planning Commission: No recommendation due to tie vote
- Staff Recommendation In light of the recent community input through the Lady's Island Plan Public Hearings, the increase of additional traffic or density in this area on a residential street is not in the best interest of the community. The rezoning of this property could result in additional traffic and density and therefore we recommend that zoning be left as T3 Neighborhood.

## 5, 7, & 9 Katy Circle Rezoning Request



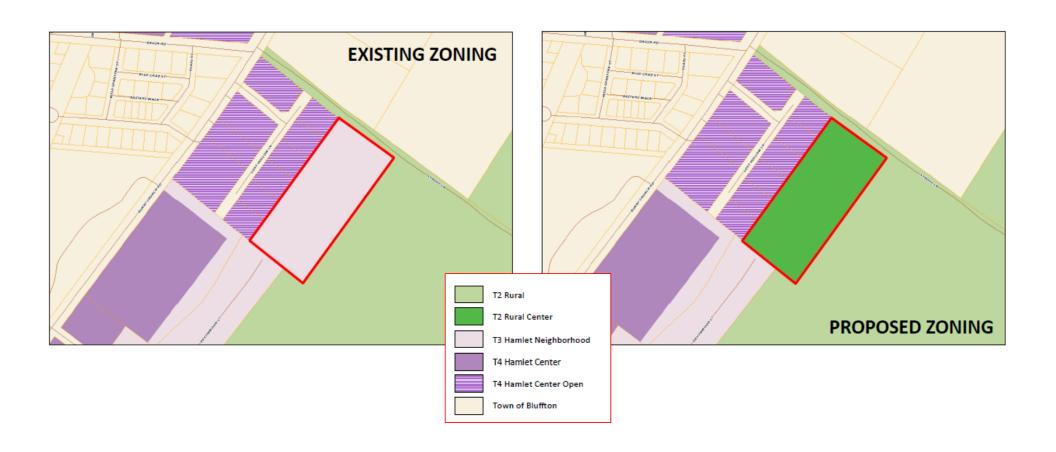
Request: T3 Neighborhood Zone to the T4-HCO Hamlet Center Open

## Stroup Lane Rezoning Request



- Applicant: Nancy Howes
- Location: in the Bluffton area on the south side of Stroup about 475 feet est of Burnt Church Road.
- Size: 5.09 acres
- Current Zoning: T3 Hamlet Neighborhood
- Proposed Zoning: T2 Rural Center

## Stroup Lane Rezoning Request

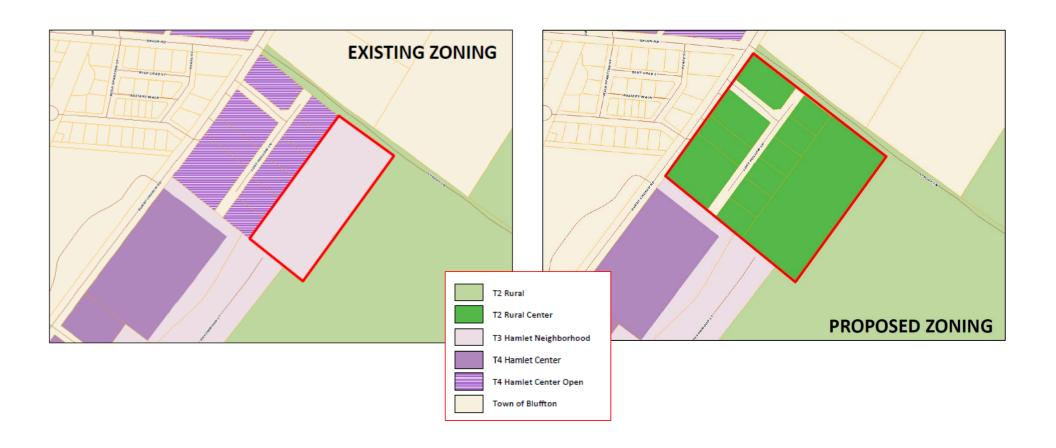


## Staff Recommendation

The proposed zoning would constitute a spot zoning and therefore cannot be supported by Community Development staff. In addition, staff has concerns about vehicular access and potential impacts on the residential subdivision located north of Stroup Lane.

However, this adjoining land uses between this parcel and Burnt Church Road (e.g. Lost Hollow Business Park and Sabrina Square) are more consistent with the uses and development standards of T2 Rural Center. Therefore, staff recommends the Planning Commission consider this rezoning request as part of an area-wide zoning amendment to T2 Rural Center to better accommodate the operation and expansion of these businesses (see Map 2).

## Staff Recommended Area Rezoning



## Sawmill Forest Rezoning Request



- Applicant: Community Development Staff
- Location: West side of Trimblestone Road approximately 550 feet north from the entrance of Sawmill Forest
- Size: 2.42 acres
- Current Zoning: Sawmill Forest PUD
- Proposed Zoning: T2 Rural
- Recommendation: Approval

## Sawmill Forest Rezoning Request





## BEAUFORT COUNTY COUNCIL

## **Agenda Item Summary**

nem mue:
SOUTHERN BEAUFORT COUNTY MAP AMENDMENT EXISTING PLANNED UNIT DEVELOPMENT (SAWMILL FOREST PUD) TO T2 RURAL
Council Committee:
NATURAL RESOURCES
Meeting Date:
January 22, 2019
Committee Presenter (Name and Title):
MELISSA PEAGLER
Issues for Consideration:
R600 032 000 0005 0000 (2.4 ACRES ON THE WEST SIDE OF TRIMBLESTONE ROAD DIRECTLY NORTH OF SAWMILL FOREST); APPLICANT: COMMUNITY DEVELOPMENT STAFF. Staff proposes to change the zoning of the parcel from Sawmill Forest PUD to T2 Rural.
Points to Consider:
THIS IS AN ACTUAL MAP CORRECTION REQUEST FROM BC COMMUNITY DEVELOPEMENT STAFF. THE PARCEL SHOULD NOT HAVE BEEN PART OF THE PUD.
Even dien grote Linkiliter Engtoner
Funding & Liability Factors:
Council Options
Council Options:
APPROVE OR DENY
Recommendation

Community Development Staff recommends approval.



## COUNTY COUNCIL OF BEAUFORT COUNTY Community Development Department

Beaufort County Government Robert Smalls Complex
Administration Building, 100 Ribaut Road
Post Office Drawer 1228, Beaufort, South Carolina 29901-1228

**TO:** Beaufort County Planning Commission

**FROM:** Robert Merchant, AICP, Deputy Community Development Director

**DATE:** December 20, 2018

**SUBJECT:** Southern Beaufort County Map Amendment from Existing Planned Unit

Development (Sawmill Forest PUD) to T2 Rural for R600 032 000 0005 0000

A. BACKGROUND:

Case No. ZMA-2018-14

Owner/Applicant: C. Nonie Johnson and JC Margaret Schultz

**Property Location:** Located on the west side of Trimblestone Road

approximately 550 feet north from the entrance of Sawmill

Forest and approximately 1,700 feet north of US 278.

**District/Map/Parcel:** R600 032 000 0005 0000

**Property Size:** 2.42 acres

Future Land Use: Neighborhood/Mixed-Use

**Current Zoning District:** Sawmill Forest Planned Unit Development (PUD)

**Proposed Zoning District:** T2 Rural

The Community Development Department is requesting the correction of an error in the official zoning map. The subject 2.43 acre property is located in southern Beaufort County on Trimblestone Road approximately 550 feet north of the entrance of Sawmill Forest (R600 032 000 0005 0000). The property is currently vacant. The Department believes that the property was zoned PUD in error as it was never part of the Sawmill Forest PUD. The property owner is interested in correcting the map error and would like the property to be rezoned T2 Rural.

The current PUD zoning presents several issues to the property owner:

- The owner believes that the PUD zoning is affecting their assessed tax value.
- The Sawmill Forest PUD is built out. If the property owner was interested in developing their property, it would be difficult to determine the allowable density, uses, and setbacks applicable to the property.

**Staff recommendation.** Staff recommends that the zoning of R600 032 000 0005 0000 be changed from Sawmill Forest PUD to T2 Rural.

## **ATTACHMENT**

A. Existing and Proposed Zoning Map





## BEAUFORT COUNTY COUNCIL

## **Agenda Item Summary**

Item Title:
SOUTHERN BEAUFORT COUNTY MAP AMENDMENT T3 HAMLET NEIGHBORHOOD TO T2 RURAL CENTER
Council Committee:
NATURAL RESOURCES
Meeting Date:
January 22, 2019
Committee Presenter (Name and Title):
ROBERT MERCHANT, DEPUTY DIRECTOR COMMUNITY DEVELOPMENT
Issues for Consideration:
R600 040 000 0448 0000 (5.09 ACRES ON THE SOUTH SIDE OF STROUP LANE ROAD APPROXIMATELY 475 FEET EAST OF BURNT CHURCH ROAD), APPLICANT: NANCY HOWES. The applicant is proposing to change the zoning of the property from T3 Hamlet Neighborhood to T2 Rural Center.
Points to Consider:
THE REQUEST MAY REQUIRE AN AREA-WIDE REZONING, NOT ONE SPECIFIC PROPERTY AS PRESENTED.
Funding & Liability Factors:
Council Options:

## Recommendation:

**PROPERTY** 

Staff recommends denial unless considered as part of an areawide rezoning that includes Lost Hollow Business Park, Sabrina Square, and the SCE&G Electric Substation (see map in staff report).

APPROVE OR DENY REQUEST; CONSIDER AREA-WIDE REZONING AND NOT JUST ONE



## **MEMORANDUM**

**TO:** Beaufort County Planning Commission

FROM: Robert Merchant, AICP, Deputy Director, Community Development Department

**DATE:** December 20, 2018

**SUBJECT:** Southern Beaufort County Map Amendment from T3 Hamlet Neighborhood to

T2 Rural Center for R600 040 000 0448 0000 (5.09 acres on the south side of

Stroup Lane Road approximately 475 feet east of Burnt Church Road)

A. BACKGROUND:

**Case No.** ZMA-2018-15

**Applicant:** Nancy E. Howes

**Property Location:** Located in the Bluffton area on the south side of Stroup

Lane Road approximately 475 feet east of Burnt Church

Road

**District/Map/Parcel:** R600 040 000 0448 0000

**Property Size:** 5.09 acres

**Future Land Use** 

**Designation:** Urban/Mixed-Use

Current Zoning District: T3 Hamlet Neighborhood

**Proposed Zoning District:** T2 Rural Center

## **B. SUMMARY OF REQUEST:**

<u>Overview:</u> The Beaufort County Community Development Department received an application to change the zoning of a 5.09 acre parcel off of Burnt Church Road from T3 Hamlet Neighborhood to T2 Rural Center. The subject parcel was zoned Alljoy Road Office Commercial/Mixed Use (OC/MU) District under the Zoning and Development Standards Ordinance from 2005 to 2014. The OC/MU district offered a wide range of residential and commercial uses. In 2014, the County adopted the Community Development Code and the zoning was changed to T3 Hamlet Neighborhood which is primarily a moderate density residential district. The current zoning was originally mapped during a charrette held in November 2011 and took effect when the CDC was adopted in December 2014.

<u>T2 Rural Center:</u> The T2 Rural Center zoning district allows for a diverse mix of land uses including residential, retail, service and some limited light industrial. The district is meant to be a lower intensity walkable transect zone. The site planning and design standards of T2 Rural Center are more flexible than those found in the higher transect zones, such as T4 Hamlet Center Open that adjoins this property to the west.

## **Neighboring Properties:**

- Lost Hollow Business Park/Sabrina Square: To the west, the property adjoins an area
  (approximately 7.5 acres) that consists of contractor's offices, a sign business, a golf cart
  repair shop, an electric substation and other similar uses (the applicant, Nancy Howes,
  has always envisioned having similar land uses on her property). These properties are
  currently zoned T4 Hamlet Center Open which is a zoning district better suited to the
  type of development found on Calhoun Street than the mix of uses found in this
  location.
- <u>"The Walk" Subdivision:</u> To the north, on the other side of Stroup Lane is land within the jurisdiction of the Town of Bluffton. This land is currently being developed by Pulte Homes as a 50 lot single-family subdivision called "The Walk."
- Other Adjoining Properties: To the east is property owned by the Ulmer Family which is protected from development by a conservation easement purchased through the Rural and Critical Lands Preservation Program. To the south is the Devonwood Court Mobile Home Park.
- **C. ANALYSIS:** Section 7.3.40 of the Community Development Code states that a zoning map amendment may be approved if the proposed amendment:
- 1. Is consistent with and furthers the goals and policies of the Comprehensive Plan and the purposes of this Development Code.

Both the Land Use and Economic Development chapters of the Comprehensive Plan identify the need to provide a sufficient quantity of suitably located land for non-retail commercial uses that promote the region's economic health and diversity. The area proposed to be rezoned adjoins and area that has a mix of service and light industrial uses. The availability of land in southern Beaufort County for these types of uses is very limited.

2. Is not in conflict with any provision of this Development Code, or the Code of Ordinances.

The application as submitted consists of a "spot zoning" since it does not adjoin any other parcels zoned T2 Rural.

3. Addresses a demonstrated community need.

As stated above, the Comprehensive Plan documents a need to accommodate non-retail commercial uses for the purposes of diversifying the region's economy and tax base.

4. Is required by changing conditions.

Not applicable.

5. Is compatible with existing and proposed uses surrounding the land subject to the application, and is the appropriate zone and uses for the land.

The proposed zoning change fits well with the surrounding land uses with the exception of the single family subdivision that is currently being developed on the north side of Stroup Lane.

6. Would not adversely impact nearby lands.

As mentioned in #5 the only potential adverse impact would be on the residential development currently being constructed on the north side of Stroup Lane. Staff believes that its design guidelines, landscaping, and screening standards should minimize any adverse visual impacts from development on this site.

7. Would result in a logical and orderly development pattern.

The site adjoins service and light industrial uses and is suitable for this type of development. The zoning would achieve this purpose.

8. Would not result in adverse impacts on the natural environment – including, but not limited to, water, air, noise, storm water management, wildlife, vegetation, wetlands, and the natural functioning of the environment.

Any future development or redevelopment of this site would be subject to the natural resource and stormwater standards in the Community Development Code.

9. Would result in development that is adequately served by public facilities (e.g. streets, potable water, sewerage, storm water management, solid waste collection and disposal, schools, parks, police, and fire and emergency facilities)

The site currently only has access on Stroup Lane which is an unpaved private road. Future development that generates over 50 peak hour trips will necessitate the need for a traffic impact analysis and would likely trigger improving the access to this site.

#### D. STAFF RECOMMENDATION:

The change of zoning of the subject property from T3 Hamlet Neighborhood to T2 Rural Center would constitute a spot zoning and therefore cannot be supported by Community Development staff. In addition, staff has concerns about vehicular access and potential impacts on the residential subdivision located north of Stroup Lane. Staff has reached out to the Town of Bluffton Planning Staff and will provide the Planning Commission with their comments when we receive them.

However, this adjoining land uses between this parcel and Burnt Church Road (e.g. Lost Hollow Business Park and Sabrina Square) are more consistent with the uses and development standards of T2 Rural Center. These types of uses – contractor's offices, light manufacturing, equipment repair, warehousing, etc. – are needed to support the growth of the greater Bluffton area. Currently, there is a very limited supply of appropriately zoned land to support these

uses. Therefore, staff recommends the the Planning Commission consider this rezoning request as part of an area-wide zoning amendment to T2 Rural Center to better accommodate the operation and expansion of these businesses (see Map 2).

## F. ATTACHMENTS:

- Existing and Proposed Zoning Map
- Recommended Area-wide Zoning Change

Map 1: Existing and proposed Zoning



Map 2: Recommended Area-wide Zoning Change



# BEAUFORT COUNTY, SOUTH CAROLINA PROPOSED COMMUNITY DEVELOPMENT CODE (CDC) ZONING MAP OR TEXT AMENDMENT / PUD MASTER PLAN CHANGE APPLICATION

TO: Beaufort County Council

Rev. Jan. 2015

-	o. Detailed County Country	
T. (2	he undersigned hereby respectfully requests that the Beaufort County Zoning/Development Stand ZDSO) be amended as described below:	lards Ordinance
1.	This is a request for a change in the (check as appropriate): ( ) PUD Master Plan Change ( ) Zoning Map Designation/Rezoning ( ) Community Development Code Te	
2.	Give exact information to locate the property for which you propose a change:  Tax District Number: 600 , Tax Map Number: 40 , Parcel Number(s): 448  Size of subject property: 5 Acres	
3.	How is this property presently zoned? (Check as appropriate)  ( ) T4NC Neighborhood Center ( ) T2RC Rural Center ( ) C3 Neighborhood No. ( ) T4HC Hamlet Center ( ) T2RN Rural Neighborhood ( ) C4 Community Center ( ) T4HCO Hamlet Center ( ) T2RNO Rural Neighborhood Open ( ) C5 Regional Center ( ) T4VC Village Center ( ) T2R Rural ( ) S1 Industrial ( ) T3N Neighborhood ( ) T1 Natural Preserve ( ) Planned Unit Development ( ) T3HN Hamlet Neighborhood ( ) Community Preservation ( ) T3E Edge ( ) T3E Edge	nter Mixed Use Mixed Use
4.	What new zoning do you propose for this property? T 2 Rural Center (Under Item 9 explain the reason(s) for your rezoning request.)	
5.	Do you own all of the property proposed for this zoning change? (X) Yes () No Only property owners or their authorized representative/agent can sign this application. If ther owners, each property owner must sign an individual application and all applications must simultaneously. If a business entity is the owner, the authorized representative/agent of the attach: 1- a copy of the power of attorney that gives him the authority to sign for the business, and the articles of incorporation that lists the names of all the owners of the business.	be submitted business must
6.	If this request involves a proposed change in the Community Development Code text, the section are:  Not in conflict with code  (Under Item 9 explain the proposed text change and reasons for the change.)	on(s) affected
7.	Is this property subject to an Overlay District? Check those which may apply:  ( ) MCAS-AO Airport Overlay District/MCAS ( ) MD Military Overlay District ( ) BC-AO Airport Overlay District/Beaufort County ( ) RQ River Quality Overlay District ( ) CPO Cultural Protection ( ) TDR Transfer of Development ( ) CFV Commercial Fishing Village	
V	The following sections of the Community Development Code (CDC) (see attached sheets) should by the applicant and attached to this application form:  a. Division 7.3.20 and 7.3.30, Comprehensive Plan Amendments and Text Amendments.  b. Division 7.3.40, Zoning map amendments (rezoning).  c. Division 1.6.60, Planned Unit Developments (PUDs) Approved Prior to Dec. 8, 2014  d. Division 6.3, Traffic Impact Analysis (for PUDs)	RECEIVEL BEG 0 6 2018 Community
		Development Dep

FILE NO: \_\_\_\_\_// Initiated by: STAFF (OWNER)

Page	e 2 of 2		- 1 101
9.	Explanation (continue on separate sl	neet if needed):	Enclosed Sheets
	understood by the undersigned that v den of proof for the proposed amend		ion will be carefully reviewed and considered, the owner.
,	Hana CHon	122	December 5, 2018 Date
Prin	Signature of Owner (see It led Nancy E Howes		Telephone Number: 843-384-333
Add	ress: 47 All Joy Rd Blufft		0
Ema	ii: Artfuldodger@har	gray.com	
Age	nt (Name/Address/Phone/email):		
APP BY THE	LICATIONS FOR COMPLETENESS. THE BEAUFORT COUNTY PLANNI A WHERE YOUR PROPERTY IS LICATION PROCESS (ATTACHED). REE WORKING DAYS AND FOUR	THE COMPLETE NG COMMISSION LOCATED. ME COMPLETE APP (4) WEEKS PRIC OR FOR NON-PI	THREE (3) WORK DAYS TO REVIEW ALD APPLICATIONS WILL BE REVIEWED FIRS IN SUBCOMMITTEE RESPONSIBLE FOR THE ETING SCHEDULES ARE LISTED ON THE LICATIONS MUST BE SUBMITTED BY NOODER FOR PLANNED UNIT DEVELOPMENT OF THE APPLICABLE
COP	NNED UNIT DEVELOPMENT (PUI IES TO THE PLANNING DEPARTM AILS.	D) APPLICANTS MENT. CONSUL	ARE REQUIRED TO SUBMIT FIFTEEN (19 T THE APPLICABLE STAFF PLANNER FO
FOR AFF	MAP AMENDMENT REQUESTS, ECTED PROPERTY AS OUTLINED	THE PLANNING IN DIV. 7.4.50 OF	G OFFICE WILL POST A NOTICE ON THE THE COMMUNITY DEVELOPMENT CODE
CON	TACT THE PLANNING DEPARTM	ENT AT (843) 255	-2140 FOR EXACT <u>APPLICATION FEES</u> .
FOR	PLANNING DEPARTMENT USE ONLY	<b>7</b> :	
Date .	Application Received: ereceived stamp below)		ing Notice Issued:
		Applicatio	on Fee Amount Received:
		Receipt No	o. for Application Fee:
Rev.	Jan. 2015	FILE NO:	// Initiated by: STAFF / OWNER

Beaufort County, SC, Proposed Community Development Code Map/Text Amendment Application

(Circle One)

# SABRINA ASSOCIATES LLC

# POST OFFICE BOX 22395

# SAVANNAH, GEORGIA 31403

December 19, 2018

Eric Greenway
Community Development Director
Beaufort County Community Development Department
Post Office Drawer 1228
Beaufort, SC 29901=1228

RE:

Notice of Public Hearing to Consider a Southern Beaufort County Map Amendment (copy attached)

Dear Mr. Greenway.

The above matter will be heard at a meeting on January 7, 2019, at 6 pm at the Bluffton Library Large Meeting Room.

At that meeting, the commission will entertain a proposal to change the zoning on parcel R600 040 000 0448 0000, owned by Nancy Hawes, to T2 Rural Center.

We are the owners of a nearby parcel, R600 039 000 0198 0000.

In addition to supporting Ms. Hawes request, we request that our property also be rezoned to T2 Rural Center at this meeting.

Please contact me directly if necessary.

Thank you for your favorable consideration of this request.

Sincerely,

Kirk M. Duffy, Manager

Phone:

912 656-4407

Email:

Sabrina@kirkduffy.net

# TOWN OF HILTON HEAD ISLAND

One Town Center Court, Hilton Head Island, S.C. 29928 (843) 341-4600 Fax (843) 842-7728 www.hiltonheadislandsc.gov

John J. McCann Mayor January 4, 2019

William D. Harkins Mayor ProTem

Robert Merchant, Assistant Director Beaufort County Community Development PO Drawer 1228

**Council Members** 

Beaufort SC 29902

David Ames Tamara Becker Marc A. Grant Thomas W. Lennox

Town Manager

RE: Beaufort County Zoning Map Amendment Application for Stroup Lane

Stephen G. Riley

Dear Rob:

Thank you for submitting a copy of the application materials for the Zoning Map Amendment for Stroup Lane to the Town of Hilton Head Island. In the spirit of the Southern Beaufort County Regional Plan's (SCBRP) implementation strategies, Town Staff has taken the opportunity to review the information and make the following comments:

The Town agrees with the County's assessment that the rezoning request to T3 would be spot zoning. However rezoning the entire area to T2 to avoid spot zoning still results in concerns regarding dirt road access and the potential creation of non-conforming uses. Additionally the potential impact of more intense development on the adjacent environmentally sensitive piece of property, the Ulmer Family tract, should be considered.

These comments are provided to for your consideration and review.

Again, thanks for the opportunity to provide input.

Respectfully Submitted.

Shawn Colin, AICP, Director of Community Development

Lisa Sulka
Mayor

Larry Toomer
Mayor Pro Tempore

Marc Orlando
Town Manager



Fred Hamilton
Dan Wood
Harry Lutz
Kimberly Chapman
Town Clerk

January 4, 2019

Robert Merchant (email to <u>robm@bcgov.net</u>)
Assistant Director
Beaufort County Planning Director
100 Ribault Road, Room 115
PO Drawer 1228
Beaufort, SC 29901-1228

RE: Stroup Lane Proposed Zoning Map Amendment

R600-040-000-0448 0000

Mr. Merchant:

Thank you for submitting a copy of the staff report for the Proposed Zoning Map Amendment for Stroup Lane. In the spirit of the Southern Beaufort County Regional Plan's (SBCRP) implementation strategies, Town of Bluffton Staff has taken the opportunity to review the information.

Although the area includes a mix of existing uses, including single family residential, restaurants and commercial businesses, the impacts of any new industrial or similar use should be taken into account with the neighboring developments. Best management practices and design regulations should be considered to minimize the impacts to adjacent property owners. Additional vehicular trips that any new use may general and the transportation impacts should be taken into account throughout the review.

Overall, the Town of Bluffton staff supports Beaufort County's staff recommendation of denial based on the reasons stated in the staff report dated December 20, 2018 along with the recommendation that a comprehensive, regional approach should be taken into account.

I would like to request that you forward me subsequent staff reports and any supplemental information that is received after this letter to my email at <a href="mailto:hcolin@townofbluffton.com">hcolin@townofbluffton.com</a> or via standard mail to Town Hall for additional review and consideration.

Sincerely,

Heather L. Colin, AICP Director of Growth Management hcolin@townofbluffton.com

Office (843)706-4592 Mobile (843)540-6946

Cc: Marc Orlando, ICMA-CM, Town Manager

Mayor and Town Council




# BEAUFORT COUNTY COUNCIL

# Agenda Item Summary


Item Title:

Lady's Island Plan 2018
Council Committee:
Natural Resources
Meeting Date:
January 22
January 22
Committee Presenter (Name and Title):
Robert Merchant, AICP, Deputy Community Development Director
Issues for Consideration:
This plan summarizes the results of a broad-based community planning process for Lady's Island. It was developed through a collaborative effort between Beaufort County, the City of Beaufort, the Town of Port Royal, multiple community organizations, advocacy groups, and many citizens. This plan includes a summary of the forces and trends influencing the island, a vision that reflects the values of the community, guidelines for new development, recommendations for managing growth relative to infrastructure, and actions needed to make the plan a reality.
Dainta to Considem
Points to Consider:
Some highlights of the Plan's recommendations include (1) Modifying the growth boundary. This would prevent future urban growth on rural margins, and limit footprint of suburban/ urban density growth. (2) Reducing density when sewer is not available. Where sewer not available, reduce density to no more than one unit per acre or base zoning, whichever is less dense. (3) Developing policies to limit fill. Minimize use of dirt fill in flood prone or low-lying properties where use of fill would enable development that could not otherwise occur. (4) Improving the transportation network. This includes implementing the recommendations of the Lady's Island Corridor Study; and (5) Increase civic engagement.
Funding & Liability Factors:
None
Council Options:
Approve or Deny Approval.
Recommendation:
Staff recommends approval.



# Lady's Island Plan - 2018

Presentation to Natural Resources Committee – January 22, 2019



# Why Plan For Lady's Island?

# No plan has ever been done specifically for Lady's Island

- New development (Walmart, Oyster Bluff, Whitehall, etc.) and resulting growth in traffic raising concerns re: decline of low country character on Lady's Island
- Concerns that growth is outstripping infrastructure
  - Roadways
  - Water & Sewer
  - Public facilities
- Public perceives lack of transparency in the development process
- Doing nothing is not an option

# **A Complete Community Effort**

- Steering Committee
  - Robert Semmler | Chair, Northern Beaufort County Implementation Committee
  - Judy Alling | Metro Planning Commission, Town of Port Royal
  - Paul Butare | Lady's Island Business & Professional Association
  - Carol Crutchfield | Beaufort County School District
  - Bill Harris | Metro Planning Commission, City of Beaufort
  - Carolyn Fermin | Beaufort County Planning Commission
  - Chuck Newton | Sea Island Corridor Coalition
  - Allen Patterson | Lady's Island Community Preservation Committee
  - Kate Schaefer | SC Coastal Conservation League
  - James Watson | St. Helena Island Representative



# **A Complete Community Effort**

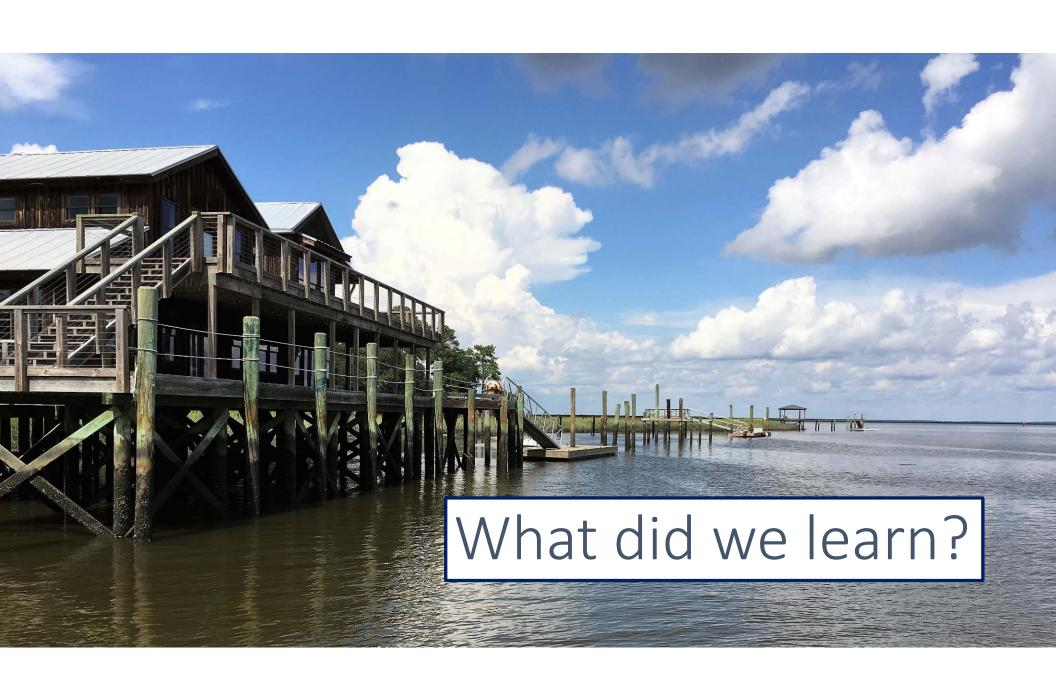
- Staff
  - Beaufort County
    - Eric Greenway, AICP | Community Development Director, AICP
    - Robert Merchant, AICP | Asst. Community Development Director
  - City of Beaufort
    - Libby Anderson, AICP | Director of Planning
    - Lauren Kelly | City Architect, Senior Planner
  - Town of Port Royal
    - Linda Bridges | Planning Administrator
  - Consultant
    - **Greg Dale** | McBride Dale Clarion, Cincinnati





# **Extensive Citizen Input**

- Foundation from Feb. 23 2017 Designing
   Lady's Island meeting (400 attendees)
- Feb. 21 2018 public input meeting (100 attendees)
- Online Survey (200 respondents)
- Apr. 18 2018 Open House (120 attendees)
- 2nd Online Survey (600 respondents)
- Nov. 29 2018 Plan Presentation (268 attendees)



# **Expressed Citizen Concerns**

- Natural Resource Protection
- Public Access to Open Spaces and Water
- Green Infrastructure
- Uniquely Lady's Island
- Growth Management
- Connected and Efficient Road Network
- City County Coordination

- Balance of Public Interest and Property Rights
- Adequate and Concurrent
   Public Facilities
- Inspired Development and Redevelopment
- Housing Choices
- Mixed Use Centers and Nodes

# **Growth Pressures Are Substantial. Current Growth Management Efforts Are Insufficient.**

Potential Residential & Commercial Growth



2.3 million square feet

Total square feet of potential remaining nonresidential development under current regulations.

# Growth may overwhelm the natural environment & infrastructure capacity if not actively managed.









Lady's Island is in two jurisdictions. Cross-border cooperative planning and implementation is essential.





# **Some Perspective:**

# This is not a simple, by-the-numbers plan

- Decisions remain that will require local government and citizen deliberation and action on multiple issues
- The "Lady's Island Plan 2018" is a vision and framework for subsequent decisionmaking
- Local jurisdictions are being asked to endorse this vision, and make a commitment to implementing key components.



# A Single Vision For Lady's Island

Lady's Island is the gateway to the Sea Islands, but it is a place that people are coming to, not just traveling through. It will be a diverse community boasting a planned mixture of rural areas: stable, residential and mixed-use neighborhoods; and dispersed village centers hosting small businesses and local institutions. Natural resources will abound: water views, access and natural resource protection are all important to quality of life. A well-planned network of connected roadways serving motorists as well as pedestrian and bicycle traffic will join the island and its surroundings. New development will respect the human scale of the island and the character of Lowcountry life. Lady's Island will be a place where smart development complements the limitations of island geography, driven by supportive governments and active residents working together to achieve this shared vision for the Island.

# Four Common Goals Guide The "Plan"

# 1. QUALITY OF PLACE

 The goal is to have a built environment with exemplary design quality that meets the living needs of its residents through strong neighborhoods and mixed-use business centers built to last for generations.

# 2. CONNECTIONS

 The goal is to have connections that tie places together with transportation and other public facilities, neighborhoods, business centers, natural areas, and water connected to each other and well served with public facilities.

# 3. NATURE

 The goal is to have natural resources preserved and protected, giving residents the opportunity to live in a quintessential Lowcountry landscape with majestic live oaks, marsh views and river access.

# 4. STEWARDSHIP

 The goal is to have growth and change managed responsibly and collaboratively by the City of Beaufort, Beaufort County and with local civic organizations.



# Seven Planning Themes Organize the Work

# **Manage Growth**

 Growth must honor available infrastructure

# **Create A Walkable Center**

 Renewed commitment to a mixed-use, pedestrian-friendly Lady's Island Center

# **Strengthen Neighborhoods**

 Reinforce and protect existing neighborhoods and business districts

# **Manage Traffic Congestion**

 Full implementation of Lady's Island Corridor Study recommendations

# **Bicycle and Pedestrian Facilities**

 Incorporate connections for pedestrians & bicycles

# **Adequate Infrastructure**

 Link development to adequate public infrastructure, stronger sewer and fill requirements

# **Transparency**

 Build community trust and engagement through improved and transparent development review processes



# **Five Essential Strategies Drive Actions**

# 1. Modify The Growth Boundary

 Prevent future urban growth on rural margins, and limit footprint of suburban/ urban density growth

# 2. Reduce Density When Sewer Is Not Available

 Where sewer not available, reduce density to no more than one unit per acre or base zoning, whichever is less dense.

# 3. Develop Policies To Limit Fill

 Minimize use of dirt fill in flood prone or low-lying properties where use of fill would enable development that could not otherwise occur.

# 4. Improve Transportation Network

Implement recommendations of the Lady's Island Corridor Study

# 5. Increase Civic Engagement

 Improve transparency and cooperation among local governments, citizens and developers structured around a formalized & re-energized LI Preservation Committee



# **Implementation Steps**

- Adoption of the Plan by City of Beaufort and Beaufort County.
- Endorsement of the Plan by Town of Port Royal, Sea Island Corridor Coalition,
   LIBPA, and SC Coastal Conservation League
- **Concurrence** on an Intergovernmental Agreement to commit to implementing the Plan
- Establish Implementation Leadership.
  - In the interim, a subcommittee of Northern Implementation Committee. More permanently, with a formalized Lady's Island Preservation Committee tasked with implemention.



# Finally:

- This presentation is only an overview. There is deeper detail in the full, 100+ page Plan document
- The Plan is the result of ten months' work by a steering committee that worked thoughtfully, cooperatively and collegially to forge a realistic framework for managing growth on Lady's Island.
- There will be more decisions to make, and this framework should consistently remind us and decision-makers why those decisions are important.



https://ladysislandplan.files.wordpress.com



# BEAUFORT COUNTY COUNCIL

# **Agenda Item Summary**

Item Title:
DISCUSSION OF REGULATION OF SHORT-TERM RENTALS - LEGAL OPINION
Council Committee:
Natural Resources
Maating Data:
Meeting Date:
January 22, 2019
Committee Presenter (Name and Title):
Chris Inglese, County Attorney & Eric Greenway, Community Development Director
Issues for Consideration:
Legal ramifications: Regulation of Short-term Rentals
Possible creation of a Citizen's Committee to study the regulation of short-term rentals
Points to Consider:
Points to Consider:
Membership of committee; time frame.
Funding & Liability Factors:
Council Options:

To create and task the committee; or to forego the creation of the committee and adopt the proposed short-term rental amendments prepared by Community Development Staff.

# Recommendation:

Create a Citizen's Committee to study the regulation of short-term rentals



# BEAUFORT COUNTY COUNCIL

# **Agenda Item Summary**

Item Title:
GIS APPLICATION - Presentation of Slider App
Council Committee:
NATURAL RESOURCES COMMITTEE
Meeting Date:
JANUARY 22, 2019
Committee Presenter (Name and Title):
DAN MORGAN, IT - GIS
Issues for Consideration:
issues for consideration.
COMPARISON OF ZONING AREAS IN SOUTHERN BEAUFORT COUNTY - PRESENTATION OF SLIDER APP
Points to Consider:
Points to Consider:
Funding & Liability Factors:
Council Options:
REQUEST FROM 2018 COUNCIL PLANNING RETREAT
Recommendation:

Design Review Board (Applicants)				
Name	Council District	Ethnicity Primary Interest on E	Date Application Received	
Docherty, John	11		March 2015	
Forrest, Edward	8		May 2016	

Current Vacancies: (0)

Pending Appointments: (0)

Reappointments: (1) \*

Authorized Membership: (7)

updated: 01.17.19

**Current Members:** 

James Atkins

Sallie Bridgwater

John M. Brock

Peter Brower

Brad Hill \*

Pearce Scott

**Donald Starkey** 

Historic Preservation Review Board (Applicants)			
Name	Council District	Date Application Received	
Lust, Elaine	8	September 2018	
Mixon, Kathryn	2 Lady's Island	August 2018	
Murphy, Holly	7	February 2018	
Pringle, Katherine	2 Lady's Island	April 2018	

Current Vacancies: (2) \*\*
Pending Appointments: (0)

Reappointments: (2) \*

Authorized Membership: (7)

updated: 01.17.19

Current Members: Rosalyn Browne

Katria Epps
Natalie Hefter
Sally Murphy \*

Cheryl Steele

<sup>\*\*</sup> Lady's Island, Historic Beaufort Foundation

Planning Commission (Applicants)			
Name	Council District	Date Application Received	
Bandoh, Abyssinia	4	December 2017	
Fritz, Gordon	2	May 2016	
Lippucci, Donald	7	March 2017	
Sweet, Richard	9	February 2018	
Winslow, Brian	2	July 2017	

Current Vacancies: (0)
Pending Appointments: (0)
Pending Appointments: (2) \*

Reappointments: (2) \*

updated: 01.17.19

Authorized Membership: (9)

**Current Members:** 

Diane Chmelik
Caroline Fermin
Kevin Hennelly
Jason Hincher
Cecily McMillan

Mitch Mitchell
Ed Pappas \*
Robert Semmler
Randolph Stewart \*

Rural and Critical Lands Preservation Board (Applicants)				
Name	Council District	Date Application Received		
Doneff, Bruce	4	February 2015		
Green, Fallon	1	May 2015		
Logan, Thomas	3	August 2018		
Lust, Elaine	8	September 2018		
Mixon, Kathryn	2	August 2018		
Taylor, Hillary	2	May 2017		

Current Vacancies: (2) \*\*
Pending Appointments: (0)

Reappointments: (6) \*

Authorized Membership: (11)

**Current Members:** 

Bob Bender \*

Susie Fripp-Gordon

Terry Hill \*

Douglas Koop

Walter Mack

Michael Mathews \*

Gail O'Kane \*

Dorothy Scanlin \*

Beekman Webb \*

**Richard Walls** 

<sup>\*\*</sup> Districts 1 & 8

Southern Beaufort County Corridor Beautification Board (Applicants)				
Name	Council District		Principlinario Energia	Date Application Received
Davis, Bob	8			August 2015
Forrest, Edward	8			May 2016
Lust, Elaine	8			September 2018

Current Vacancies: (1) \*\*
Pending Appointments: (0)
Reappointments: (0) \*

Authorized Membership: (9)

**Current Members:** 

Randy Boehme Sallie Bridgwater Stephen Brown

Roberta Cope-Foss Carol Humphrey Douglas Novak Glenn Stanford Todd Theodore

\*\* District 5

updated 1.17.19

Stormwater Management Utility Board (Applicants)			
Name	Council District	Ethnicity	Date Application Received
Andrews, Steven Wade	4		January 2019
Clark, James	4		December 2018
Doneff, Bruce	4		February 2015
Whitworth, Brian F.	4		September 2015

Current Vacancies: (1) \*\*
Pending Appointments: (0)

Reappointments: (0) \*

Authorized Membership: (7)

Current Members:
William Bruggeman
James Fargher

Marc Feinberg
Patrick Mitchell

Allyn Schneider Donald Smith, Jr.

Ex-Officio: Andy Kinghorn, Van Willis, Scott Liggett, Kimberly Jones

updated 1.17.19

<sup>\*\*</sup> Stormwater Dist. 6 (unincorporated Port Royal Island)

Zoning Board of Appeals (Applicants)					
Name	Council District	Ethnishy	Primary Interest or Excentise	Other ABC Interest	Date Application Received
McGinnis, Mark	9				February 2018
Taylor, Hillary	2				May 2017
Winslow, Brian	2				July 2017

Current Vacancies: (1) \*\*
Pending Appointments: (0)
Reappointments: (1) \*

Authorized Membership: (7)

\*\* Southern Beaufort County

updated 1.17.19

Current Members: John Chemsak \* Thomas Gasparini Kevin Mack

William Mitchell

Bernard Rivers Chester Williams

# ADD-ONS

The document(s) herein were provided to Council for information and/or discussion after release of the official agenda and backup items.

Topic: Driveway Apron and Culvert Procedures Change

Date Submitted: January 22, 2019

Submitted By: Eric Larson

Venue: Natural Resources Committee



# BEAUFORT COUNTY COUNCIL

# **Agenda Item Summary**

### Item Title:

Driveway Apron and Culvert Installation Procedures change

### Council Committee:

Natural Resources

### Meeting Date:

January 22, 2019, 2:00 pm

### Committee Presenter (Name and Title):

Eric Larson, Stormwater Manager

### **Issues for Consideration:**

The County has had a long standing unwritten procedure to install, using County resources, a driveway culvert for an encroachment permit applicant for a fee of \$399. Staff is recommending ending this policy.

### Points to Consider:

The requests for the County to perform this service are only a few each year. In 2018, we performed 10 installs in contrast to 307 residential permits for detached single family homes. The issue came up due to a problem with handling the \$399 fee, causing staff we rethink this topic. Also, the cost to provide this service far exceeds \$399. There is no record of how this policy and fee amount was determined. Staff has been unable to find any documentation as to the adoption of the policy.

### Funding & Liability Factors:

The County losses money on this transaction. Also, there is concern of mismanagement of funds that are collected at the Public Works office.

### **Council Options:**

This is provided for information only.

### Recommendation:

Administration has elected to end this unwritten practice and will be issuing a press release this week informing the public. Staff is completing 4 outstanding requests received prior to this change.

Topic: Driveway Apron and Culvert Procedures Change

Date Submitted: January 22, 2019

Submitted By: Eric Larson

Venue: Natural Resources Committee

- DO NOT EXCEED ONE PAGE -

Created January 2019



### MEMORANDUM

TO: All Residents and Employees of Beaufort County

FROM: Eric Larson, P.E., Director of Environmental Engineering & Land Management

Manager of Stormwater Utility

SUBJECT: Driveway Apron and Culvert Installation on County Roads

DATE: 12/13/2018

Effective immediately, Beaufort County Public Works will be discontinuing (refer to the attached technical memo recommending this change in policy) its service of installing a driveway asphalt apron and culvert for a fee, within County Right-of-Way for residents who request this service after completing an Encroachment Permit. Residents who now apply for an Encroachment Permit for a driveway must follow all SCDOT specifications for residential driveways (outlined in SCDOT Detail Sheets and SCDOT ARMS manual example, attached with this memorandum) and have the entrance installed by either a qualified contractor or do the installation themselves. As stated in the Beaufort County Encroachment Permit, all residents must contact Beaufort County Public Works 24 Hours prior to installation. After installing a driveway on a County road, the resident must then contact the Special Projects Engineer with Beaufort County Public Works to inspect that the driveway meets all County requirements to receive final approval and permit release.



### MEMORANDUM

TO:

Eric Larson, P.E., Director of Environmental Engineering & Land Management

Manager of Stormwater Utility

David Wilhelm, P.E., Director of Public Works

FROM:

Tanner Powell, Special Projects Engineer

SUBJECT: Determination on Driveway Apron and Culvert Installation on County Roads

DATE:

11/26/2018

BACKGROUND: Beaufort County Public Works has an unwritten "policy" that Beaufort County Public Works will install a driveway asphalt apron and culvert for \$399 within County Right-of-Way for residents who request this service after completing an Encroachment Permit.

RECOMMENDATION: Due to the low volume of these installations, (only 10 in the last 12 months), and the excessive cost in material and labor compared to what residents pay for the installation, it is my recommendation that effective January 1, 2019, Beaufort County no longer provides the driveway installation service. Residents after this date should apply for an Encroachment permit and follow all "SCDOT specifications for residential driveways" to install the entrance with either a qualified contractor or do the installation themselves. As stated in the Beaufort County Encroachment Permit, all residents must contact Beaufort County Public Works 24 Hours prior to installation. After installing a driveway on a County road, the resident must then contact the Special Projects Engineer with Beaufort County Public Works to inspect that the driveway meets all County requirements to receive final approval and permit release.

