COUNTY COUNCIL OF BEAUFORT COUNTY

ADMINISTRATION BUILDING BEAUFORT COUNTY GOVERNMENT ROBERT SMALLS COMPLEX 100 RIBAUT ROAD

POST OFFICE DRAWER 1228 BEAUFORT, SOUTH CAROLINA 29901-1228 TELEPHONE: (843) 255-2180

www.bcgov.net

GARY T. KUBIC COUNTY ADMINISTRATOR

JOSHUA A. GRUBER DEPUTY COUNTY ADMINISTRATOR SPECIAL COUNSEL

THOMAS J. KEAVENY, II COUNTY ATTORNEY

ASHLEY M. BENNETT CLERK TO COUNCIL

D. PAUL SOMMERVILLE CHAIRMAN

GERALD W. STEWART VICE CHAIRMAN

COUNCIL MEMBERS

RICK CAPORALE
MICHAEL E. COVERT
GERALD DAWSON
BRIAN E. FLEWELLING
STEVEN G. FOBES
YORK GLOVER, SR.
ALICE G. HOWARD
STEWART H. RODMAN
ROBERTS "TABOR" VAUX

AGENDA COUNTY COUNCIL OF BEAUFORT COUNTY CAUCUS

Monday, January 23, 2017 5:00 p.m.

Executive Conference Room, Administration Building Beaufort County Government Robert Smalls Complex 100 Ribaut Road, Beaufort

1. CALL TO ORDER – 5:00 P.M.

2. EXECUTIVE SESSION

- A. Matters incident to proposed contractual negotiations and the purchase of real property South Carolina Battleground Trust
- B. Receipt of legal advice relative to possible purchase of real property
- C. Receipt of legal advice relative to possible contract for the sale of real property

3. CAUCUS

- A. Status of Hurricane Matthew Recovery Process (backup)
- B. Receipt of County Administrator's Two-Week Progress Report (backup)
- C. Receipt of Deputy County Administrator / Special Counsel's Two-Week Progress Report (backup)
- D. Discussion of Consent Agenda
- E. Discussion is Not Limited to Agenda Items

4. ADJOURNMENT







Beaufort County
Hurricane Matthew
Recovery Briefing
January 23, 2017
(Day 108)

A Report to County Council



Outline

- Debris Removal
 - Road (public and private)
 - Marine
 - Stormwater
- Damage Assessment
 - Private Property
 - County Facilities
- Public Assistance funding
- Individual Assistance funding
 - Human Services assistance to the public
- Status of County Operations



Public Road Debris

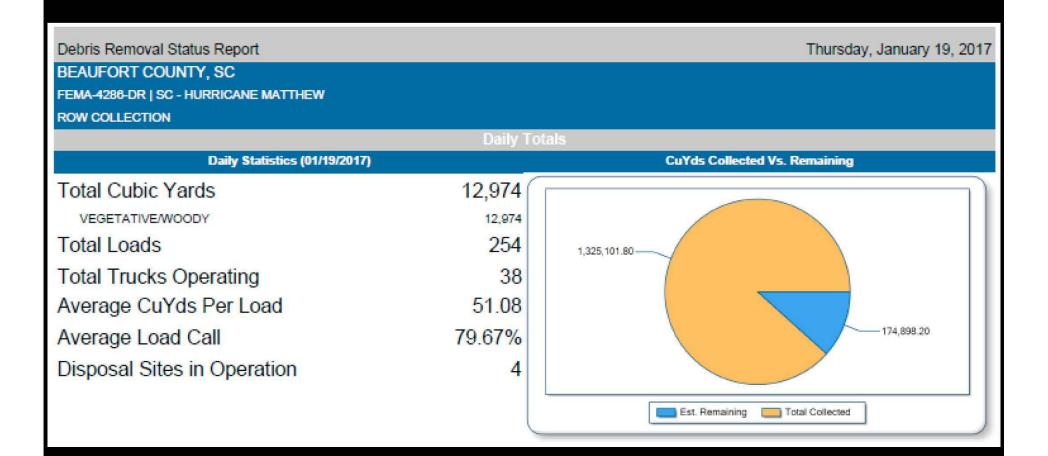
- As of January 19, 2017:
 - 1,325,102 CY collected from Public Roads (27,477 loads)
 - 174,898 CY estimated remaining *
 - As high as 122 trucks operating; currently 38
 - 61,368 hanging limbs removed
 - 3,095 leaning trees removed
 - 209 stumps removed
- 4 Debris Management Sites
- 77th day of operation
- Work also includes 27 school campuses and the public roads in 3 municipal areas
- 1st Pass was completed on 12/2/16
- 2nd Pass was considered complete on 12/23/16
- Still on schedule to be complete by end of Feb.

* Based on 1.5 mil. CY to be collected. Does not include stumps, SW and Marine Debris sites



Town of Hilton Head Island Debris

- Separate Contract with Crowder Gulf
- Estimated total cost for Debris = \$50 mil.
 - Expended to date: \$4.2 mil (through Nov. 2)
- Estimated total volume for Debris = 2.5 mil C.Y.
 - Collected to date: 1,819,898 CY (through 1/18/17)
 - Hangers 42,402
 - Leaners 5,256
 - Mulch removed 612,968 CY
 - Sold to paper mill, local farms, Oakwood Landfill, Fire wood supply company, Lumber supply company, a hardwood sawmill and to the Port of Savannah for logs to be exported to Ho Chi Minh City, Vietnam



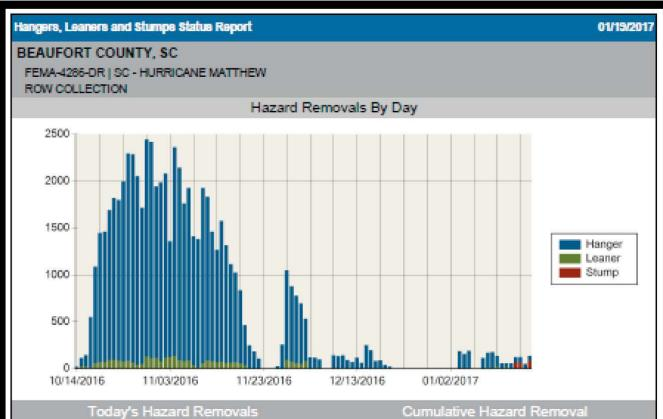


Debris Removal Status Report		Thursday, January 19, 2017
	Project [*]	
Total Cubic Yards Total Loads Days Operational Average Cubic Yards Per Load Maximum Day Cubic Yards Average Day Cubic Yards Average Load Call	1,325,102 27,477 77 48 33,776 17,209 78,68%	35000 30000 250000 15000 5000 5000 5000 5000 50



Debris Removal Status Report Thursday, January 19, 2017 Today and Job to Date DMS Statistics DMS CuYds To Date Site Name Today JTD PINCKNEY POINT DUMP BRICKYARD POINT LANDFILL 0.0 4,809.0 CONSTRUCTION&DEMOLITION 0.0 4.809.0 OAKWOOD LANDFILL 6.634.5 238,277.7 DAUFUSKIE ISLAND DMS **IHLY FARMS DUMP** VEGETATIVE/WOODY 6,634.5 238,277.7 HENRY ISLAND DUMP 3,446.0 610,390.4 HENRY ISLAND DUMP VEGETATIVE/WOODY 3,446.0 610.390.4 DAUFUSKIE ISLAND DMS IHLY FARMS DUMP 1,811.5 302,415.6 BRICKYARD POINT LANDFILL VEGETATIVE/WOODY 1,811.5 302,415.6 OAKWOOD LANDFILL 661.7 0 200000 400000 600000 800000 0.0 CONSTRUCTION&DEMOLITION 0.0 661.7 PINCKNEY POINT DUMP 1,081.6 168,547.6 VEGETATIVE/WOODY 1.081.6 168,547.6





Hanger

Leaner

Stump Removal Minimum

Today's Hazard Removals

We will be a second of the second
Promotes to Ende

Ü

Estimated

Total Crews in the Field	2
Hangers	Totals
1A-HANGER REMOVAL PER TREE	47
Leaners	Totals
2A-TREE REMOVAL 6 - 12.99 IN DIAMETER	1
28-TREE REMOVAL 13 - 24.99 IN DIAMETER	1
2C-TREE REMOVAL 25 - 38.99 IN DIAMETER	1
Stumps	Totals
96A-UPROOTED STUMP COLLECTION (PER CY) 0-14.99 MI	84

Stump	Ö	209	0.0 %
Total 0		64,872	
Pro	ductivity	Statistics.	
Hanger Removal Maximum		2,313	
Hanger Removal Average		777	
Hanger Removal Minimum		2	
Leaner Removal Maximum		138	
Leaner Removal Average		48	
Leener Removal Minimum		1	
Stump Removal Maximum		84	
Stump Removal Average		70	

Percent

0.0%

0.0%

81,388

3,005



Schedule

Matthew Impact 10.8.16

IMMEDIATE RESPONSE

FIRST PASS OF DEBRIS REMOVAL Estimated 30-60 Days SECOND PASS OF DEBRIS REMOVAL Estimated 60-120 Days THIRD AND FINAL PASS Estimated 120-180 Days

Activities included:

- Emergency Road Clearing (Push)
- Conduct preliminary damage assessments.
- Identify and assess debris management site
- County activated contracts with prepositioned debris hauling contractor (Ceres Environmental) and debris monitoring contractors (Tetra Tech)
- Request for Public
 Assistance made to
 FEMA through South
 Carolina Emergency
 Management
 Department

Activities include:

- Debris Contractor Ceres has initiated debris removal activities
- All debris removal is being monitored and documented in accordance with FEMA regulations
- Dangerous hanging limbs affecting the public Rights-of-Way are being removed
- Hazardous leaning trees affecting the public rightsof-way are being removed
- Beaufort County has requested a waiver from FEMA to allow debris collection from Rights of Way on Private roads

Activities include:

- Hanging limb and leaning tree removal will be completed
- Contractors will make a second pass of debris removal on all roads
- The County will identify the need for additional debris removal programs;
 - Waterways
 - Derelict Vessels
 - Parks
- Damage complaints will be signed-off when rectified

Activities include:

- Third and final pass of debris removal will be made
- Remaining damage complaints will be closed out
- Debris management sites will be remediated
- Contractors will be released

Public and Private Road Debris

- Residents are asked to sort Class 1 and Class 2 debris into separate piles on the right-of-way at their residence for collection. The separation categories for debris placed at rights-of-way are:
 - Class 1 waste includes small limbs, leaves and landscape trimmings.
 - Class 2 waste includes building materials, drywall, lumber, carpet, furniture, mattresses and plumbing items.
- The County advises residents not to block fire hydrants, stormwater ditches or utility boxes when placing items at the right-of-way

IMPORTANT NOTICE TO THE PUBLIC

- ALL debris needs to be out on the edge of the road NOW. Once 3rd and final pass occurs on the street, the crews WILL NOT return. Our monitoring firms are documenting which roads have been serviced and the County will not be able to send the crews back for a "4th pass"
- ONLY storm debris from October 7 is allowed. CERES is seeing a trend of newer, "green" debris from routine landscape maintenance being set out for collection.

Convenience Centers

- All Beaufort County Convenience Centers are accepting <u>limited</u> amounts of <u>non-storm</u> generated yard waste (Class 1)
- Class 1 waste accepted at Convenience
 Centers includes small limbs and landscape
 trimmings. No leaves will be accepted at
 Convenience Centers. Capacity for this
 material is limited. No trailers or large loads
 will be accepted. Residents who wish to drop
 off waste in bags should use paper bags.
 Plastic bags are prohibited

Private Road Debris (PPDR)

- On October 29, 2016, FEMA approved the County's request to remove debris from private roads
- As of January 20, 2017, FEMA has approved private roads in 76 communities for PPDR. 1 others are pending approval. None to be submitted. 4 withdrawals. 3 denied (driveways)
- As of January 5, 2017, the "first pass" has been completed in 61 of the 70 communities; 54 have had a "second pass"

PPDR as of Jan. 20, 2017

- Battery Townhomes
- Bay Pointe Vistas
- Beach Field
- Bermuda Bluff
- Bloody Point
- Blue Gray Estate
- Bluffton Park
- Callawassie Island
- Cane Island Retreat
- Cat Island
- Cedar Cove at Haig Point
- Cedar Lake
- Celadon
- Cheechessee Creek
- City Walk
- Coffin Point Plantation
- Colleton River
- Coosaw Point
- Dataw Island
- Distant Island
- Edgefield

- Fernlakes
- Fripp Island POA
- Haig Point Club
- Harbor Island
- Heritage Lakes
- Heyward Point
- Hidden Lakes
- Inlet @ Bermuda Bluff
- Islands of Beaufort
- Liberty Point
- Live Oaks at Battery Creek
- Marshes at Lady's Island
- May River Plantation
- May River Preserve
- Melrose Resort
- Meridian Cottages
- Moss Creek
- Oakridge
- Olde Tabby Park
- Oldfield
- Overlook at Battery Creek
- Picket Fences

- Pinckney Retreat
- Pine Forest Village
- Pleasant Farm
- Pleasant Point
- Polawana Island
- Port Royal Landing
- Ribaut Island
- River House Plantation
- River Oaks
- Rose Dhu Creek
- Rose Hill Plantation
- Sandy Pointe
- Shady Glen
- Shammy Creek Landing
- Spring Island
- Stock Farm
- Tabby Road
- Tansi Village
- The Crescent
- The Farm at Buckwalter
 - Traditions at Old Carolina
- Tuxedo Park

- Victoria Bluff
- Vivian's Island
- Walling Grove
- Wellstone at Bluffton
- Willow Point
- Windmill Harbour
- Wrights Point
- Yacht Club Estate



Pending PPDR 1/20/17

Pending FEMA:

Palmetto Place

Denied by FEMA:

- Fig Beach Club
- Mariner Horizontal Property
- The Preserve at Woodbridge

- Withdrawn:
 - Hampton Hall Club
 - Old Point Townhouse
 Condo Assoc.
 - Shadow Moss
 - Westgate Circle
- Yet to be submitted to FEMA:
 - None



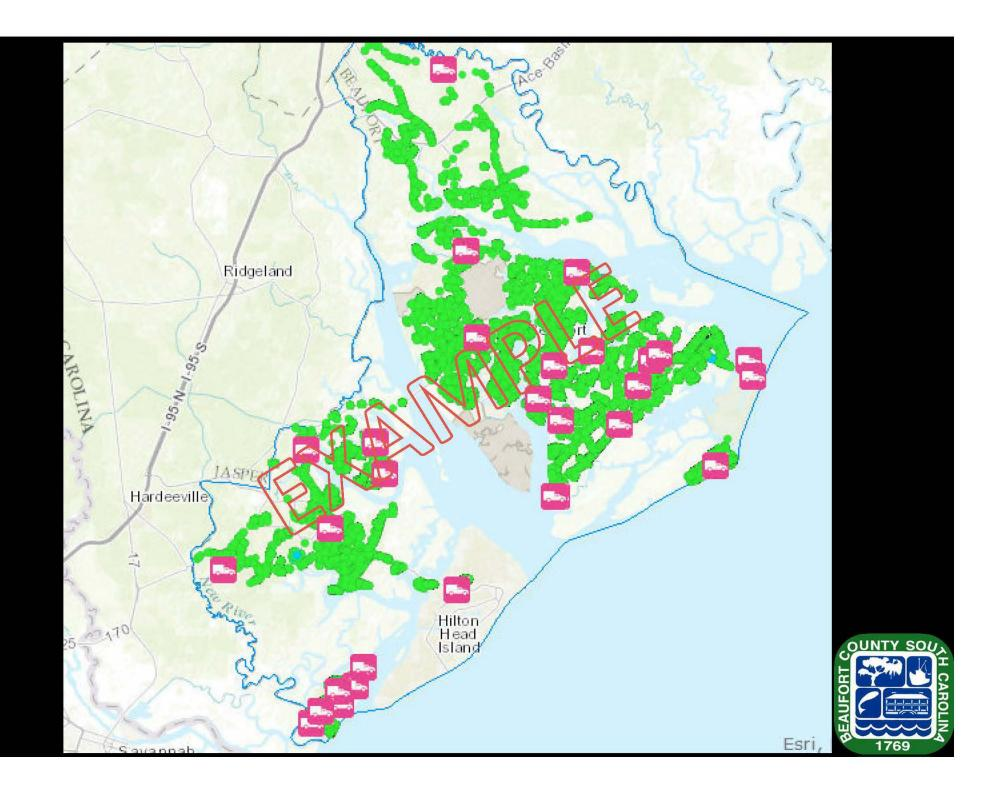
PPDR status 1/9/17

No:	Name:	Approval:	Start:	1st Pass	2nd Pass	3rd Pass	Complete:
1	Inlet at Bermuda Bluff	11/04/16	11/04/16	11/05/16	12/10/2016	0.	28
2	Distant Island	11/04/16	11/04/16	12/01/16			
3	Cane Island Retreat	11/04/16	11/05/16	11/08/16	12/4/2016		
4	Callawassie Island	11/05/16	11/05/16	11/23/16	12/22/2016		
5	Fripp Island	11/05/16	11/06/16	12/18/16			
6	Pinckney Retreat	11/05/16	11/07/16	11/10/16	12/4/2016		
7	Picket Fences	11/05/16	11/06/16	11/09/16	12/9/2016		
8	Port Royal Landing	11/05/16	11/05/16	11/07/16	12/16/2016	Ţ.	
	Willow Point	11/05/16	11/05/16	11/07/16	12/9/2016		
10	Overlook @Battery Creek	11/07/16	11/08/16	11/09/16	12/9/2016	(
	Marshes @ Lady's Island	11/07/16	11/08/16	11/08/16	12/10/2016		73
12	City Walk	11/07/16	11/08/16	11/12/16	12/5/2016		
13	Rose Hill	11/07/16	11/09/16	11/30/16	12/17/2016		74
14	Yacht Club Estates	11/07/16	11/08/16	11/09/16	12/9/2016		
15	Hidden Lakes	11/07/16	11/08/16	11/19/16	12/18/2016		
16	Fern Lakes	11/07/16	11/09/16	12/03/16	12/18/2016		
17	Dataw Island	11/07/16	11/09/16	11/19/16	12/21/2016	J.	30
18	River Oaks	11/07/16	11/08/16	11/27/16	12/9/2016		
19	Farm at Buckwalter	11/08/16	11/10/16	11/17/16	12/16/2016		31
20	Spring Island	11/08/16	11/10/16	12/18/16		1-	
21	Walling Grove	11/08/16	11/09/16	11/18/16	12/9/2016		
22	Ribaut Island Regime	11/08/16	11/09/16	11/10/16	12/09//2016		
23	Windmill Harbor	11/09/16	11/10/16	11/18/16	12/5/2016		4
24	Shammy Creek	11/09/16	11/09/16	11/12/16	12/17/2016		
25	Bloody Point	11/09/16	11/10/16		-0v -		ă.
26	Edgefield	11/09/16	11/11/16	11/19/16	12/9/2016	ğ.	
27	Wrights Point	11/09/16	11/10/16	11/13/16	12/5/2016		3
28	Pine Forest	11/09/16	11/11/16	11/27/16	12/18/2016		
29	Tansi Village	11/09/16	11/10/16	11/17/16	12/4/2016		74
30	Tuxedo Park	11/09/16	11/10/16	11/17/16	12/11/2016		
31	Haig Point	11/09/16	11/10/16				
32	Live Oaks at Battery Creek	11/10/16	11/11/16	11/16/16	12/5/2016		
33	Vivians Island	11/10/16	11/10/16	11/13/16	12/17/2016		
34	Battery Point	11/10/16	11/11/16	11/14/16	12/12/2016		
35	Pleasant Point	11/10/16	11/10/16	11/13/16	12/18/2016		
36	Stock Farm	11/14/16	11/15/16	11/17/16	12/12/2016	Š.	
37	Rose Dhu Creek	11/14/16	11/15/16	11/27/16	12/18/2016	2	7.5
38	Melrose Property Owners	11/14/16	11/15/16				
39	Victoria Bluff	11/14/16	11/15/16	11/28/16	12/18/2016		4

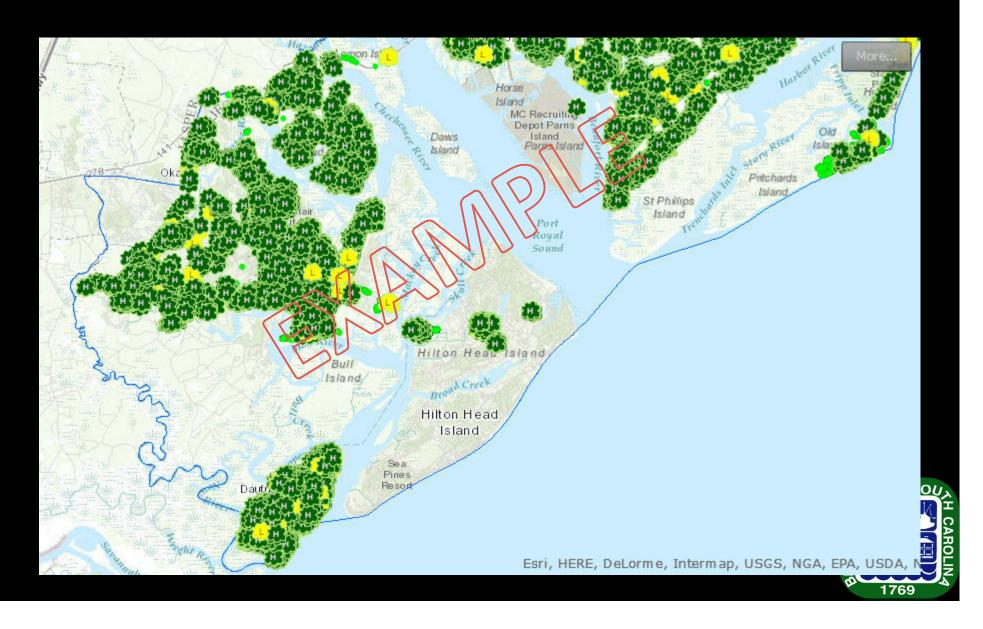


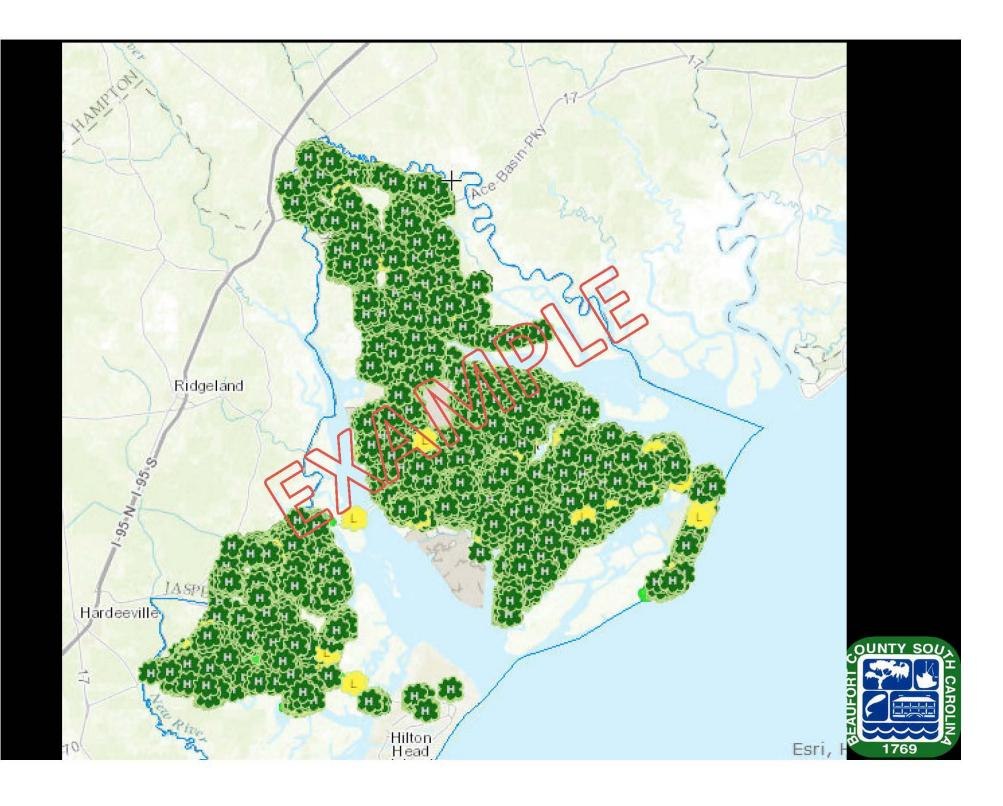
PPDR status 1/9/17

Mari	Name:	Approval:	Start:	1st Pass	2nd Pass	3rd Pass	Completes
A TURNEY PROPERTY.	WW. W. P. L. P. C.			CALL THE PARTY OF	A STATE OF THE PARTY OF THE PAR	ord Pass	Complete:
	Heyward Point	11/14/16					
	Bermuda Bluff	11/14/16		The state of the s	10		
	The Crescent	11/14/16			The state of the s		
0.00	Polowana Island Comm	11/21/16		12/03/16	The second secon		
	Heritage Lakes	11/21/16					
	Tabby Roads Community	11/21/16					
46	Traditions at Old Carolina	11/21/16			12/12/2016		
47	Bluffton Park	11/21/16	11/21/16	11/29/16	12/12/2016		
48	Sandy Point	11/21/16	11/21/16	11/29/16	12/18/2016		
49	May River Plantation	11/21/16	11/21/16	11/29/16	12/21/2016		
50	River House Plantation	11/21/16	11/21/16	12/03/16	12/18/2016		
51	Coffin Point Plantation	11/21/16	11/21/16	12/19/16			
52	Liberty Point	11/21/16	11/21/16	11/23/16	12/4/2016		
53	May River Preserve	11/28/16		12/04/16	12/18/2016		
54	Harbor Island	11/21/16	11/29/16	12/16/16	12/20/2016		
55	Cat Island	11/15/16	11/16/16	11/28/16	12/11/2016		
56	Pleasant Farm	12/04/16	12/04/16	12/10/16	12/20/2016		
57	Bay pointe vistas	12/04/16	12/08/16	12/12/16	12/19/2016		
58	Wellstone 2 bluffton	12/04/16	12/08/16	12/09/16	12/19/2016		
59	Coosaw Point	12/07/16					
60	Chechessee Creek	12/07/16	12/08/16	12/17/16			
61	Blue Gray Estates	12/07/16		12/12/16	12/17/2016		
62	Shady Glenn	12/08/16		12/10/16			
	Moss Creek	12/09/16		12/19/16			
64	Islands of Beaufort	12/17/16		01/04/17			
107.0	Battery Town Homes	12/17/16					
	Cedar Cove at Hage Point	12/17/16					
	Old Tabby Park	12/19/16				5	
_	Merridian Cottages	12/19/16					
	Oldfield Club	01/03/17			ĺ		
200	Beach Field	01/03/17					
-77.74	Oakridge	01/03/17					



"Hangers", "Leaners", & Stumps





Stumps

- Inventory complete
- Two categories (within ROW):
 - Extracted = 160
 - In place = 100
 - FEMA advised County all stumps are eligible for removal on January 13, 2017
- Cost is included in current task orders



Marine Debris

- Boats, Docks, other debris obstructing the navigable waters
- The County is questioning if this is the responsibility of the County, SC-DNR, SC-DHEC/OCRM, SC-EMD, or USACE
 - Both SC-EMD and FEMA are working with the County for answers
 - Both DNR and DHEC have sent letters to SC-EMD stating the responsibility is not theirs
 - County has requested an opinion from the Attorney General's office.



Marine Debris action to date

- SC-DNR and US Coast Guard did hazard removal in the navigable channels in the first days after the storm
- Efforts are ongoing by DNR to identify and inventory the vessels and debris
- County is currently advertising for bids.
 Activating the mutual aid agreement with ToHHI is another option. SC-EMD and FEMA have stated we cannot change order the task to CERES.
 - Cost to remove is unknown at this time



MS4 Infrastructure Debris

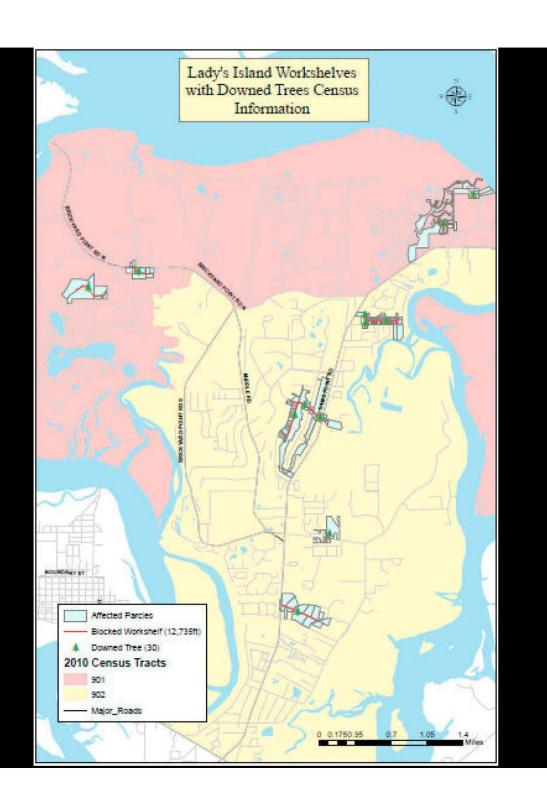
- Fallen trees, woody debris washed into and blocking ditches and pipes within County maintained easements
- Identification and Inventory is complete
 - NRCS staff on site today and tomorrow for assessment
 - Cost estimate \$524,036
- Pursuing USDA funding prior to submittal to FEMA as part of Public Assistance
 - Allows 100% reimbursement for monitoring up to 7.5% of debris cost
- Follows same time frame as other debris
 - If awarded USDA funding, we have 220 days from the date of the agreement

MS4 Infrastructure Debris

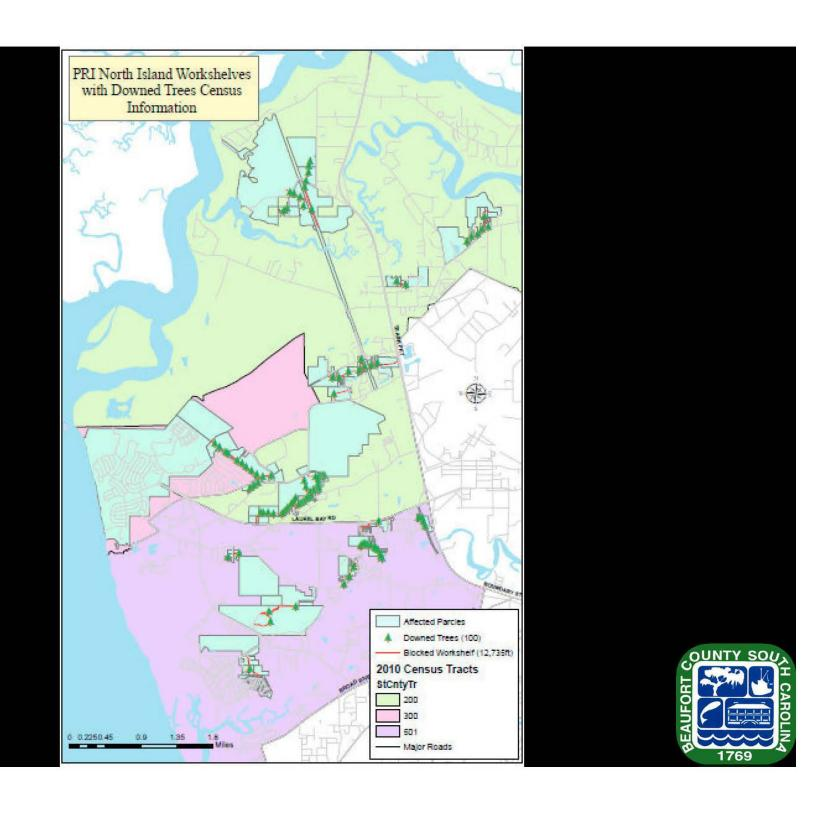
DISTRICT	Lady's Island	Port Royal Island (North)	Port Royal Island (South)	Sheldon	St. Helena	Bluffton	
Number of Downed							Total = 249
Trees	30	100	57	40	107	15	Trees Down
Workshelf with Downed							Total = 36.92
Trees	12,735ft	51,943ft	18,059ft	67,372ft	42,487ft	2,312ft	Miles

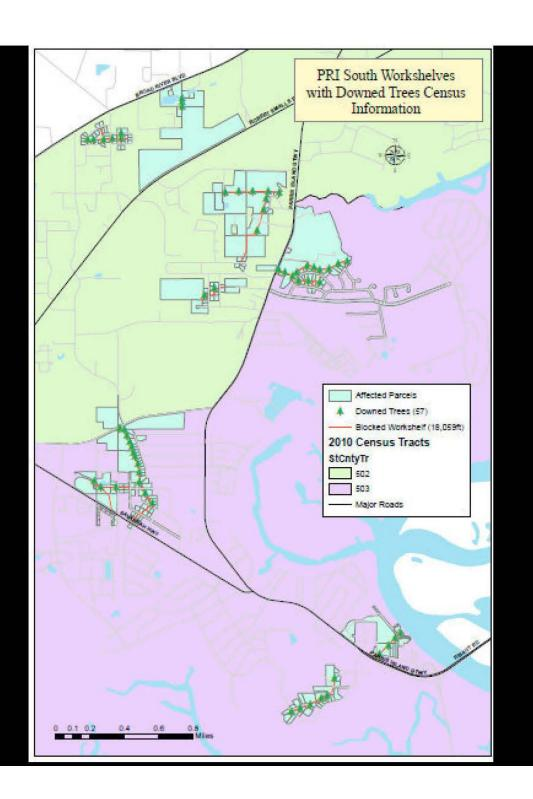
- In-house crews have performed limited work in clearing; likely will assist CERES in certain areas
- CERES to take over and complete
- Grant pending approval/denial by USDA



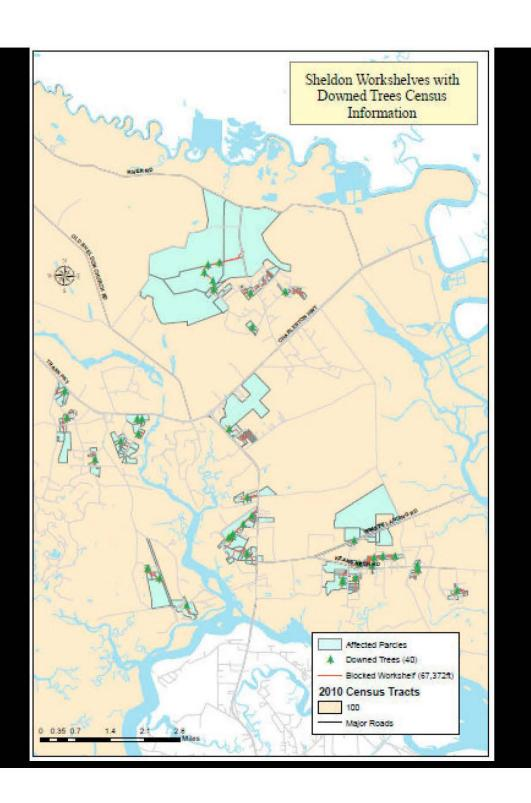




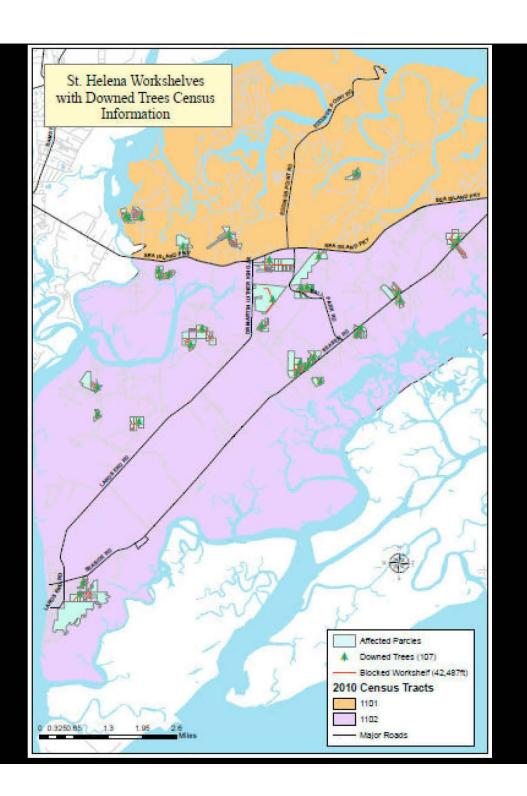




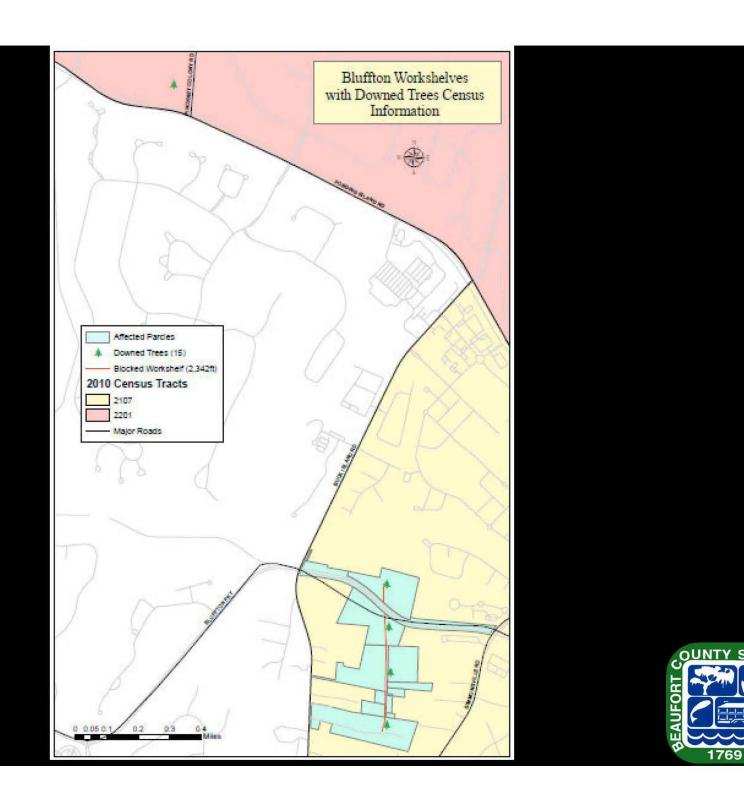












FEMA reimbursement Program

- The County is participating in a newer pilot debris program by FEMA
- Increases percentage of reimbursement during the first 90 days (85% first 30 days, 80% next 60 days, then 75% up to 180 days)
- Since DHEC and FEMA approved our debris plan in advance of the event, it increases reimbursement by 2%

Damage Assessment

- As of November 10, 2016 w/ Jan. 18, 2017 update:
- Countywide assessment is complete
- 1,055 parcels with damage (excl. HHI)
 - 71 with damaged structures >50% (excl. HHI)
- Estimated cost \$34,108,749
 - Does not include ToHHI's 19,688 parcels inspected. These numbers will not be available until next year when annual permitting reports are available to value cost of all permitted repairs
- County Building Inspection has issued 356 emergency related permits (316 building, 40 electrical)



Town of Hilton Head Island Damage

- As of Jan. 16, 2017:
- Assessment is complete
- 2,858 parcels with damage
 - 30 with damaged structures >50%
- Estimated cost \$74,786,792
- Town Building Inspection has issued 750 emergency related permits



Damage Assessment - Beaufort County

(Final Estimates Through 11/10/2016)

Location	All Parcels Damaged	D	Damage (\$\$)	
Unincomposated Posters/Postfort				
Unincorporated Burton/Beaufort	132	11	\$	3,399,522
Bluffton/Okatie (Town & Unincorporated)	219	9	\$	6,867,950
Town Of Port Royal	68	4	\$	1,976,771
St. Helena	193	15	\$	4,382,225
Sheldon	20	O	\$	711,330
Lady's Island	124	11	\$	7,174,925
Fripp Island	49	8	\$	1,728,400
Daufuskie	16	5	\$	1,642,500
City Of Beaufort	234	8	\$	6,225,126
Hilton Head (Residential)	2792	28	\$	69,113,792
Hilton Head (Initial Commercial/Businesses)	66	2	\$	5,673,000
TOTAL	3913	101	\$:	108,895,541

NOTE 1: Damage Assessment is complete in all parts of the County



County Facilities (1/20/17)

- Facilities Management reported damage to 178 separate facilities / structures / grounds
- Much of the work was done by staff.
 - Cost summary is pending
- Staff working with Insurance Reserve Fund prior to submittal to FEMA for Public Assistance
- Debris on sites being cleared by Public Works, Grounds, and/or the County's contractor.
 - Cost included in Debris Removal costs

Beaufort County Facility Management

Facility Inventory Updated 1/20/2017

	Opudieu frauzu fr			
Facility	Location	Description	Damage to Building	Damage to Grounds
1 18 John Gelt Road	18 John Call Road	offices-Clemeon Extension	an artistation of the second states and the	
2 A. Home Building	104 Ribeut Road, Beaufort	Single story building		
3 A. Home Nature Park	2540 Azales Drive, Beautort	Passive Park		Debris needs to be removed and trees down
4 Administration Building	100 Ribsett Road, Beaufort	Multi-story bidg	Wet carpet & ceiling tiles in Register of Deeds, Assessor's Office, Employee Services and Building Codes.	Situmps needs to be namoved
5 Agress Major Community Certer	21 Agress Major Road,	Single story bidg., ball fields	Control of the second of the s	peter producers along
d Aljoy Boat Landing	285 Alijoy Road	Sout Landing/fost system		
7 Atlamatia	141 Balleys Road	Passive Park		Trees down at the back of the Park
5 Animal Shelter	25 Shelter Church Road, Beaufort	Single story building	Leak near HVAC vent	Constitution of the same
9 Animal Shelter Cel Building	25 Shelter Church Road, Beaufort	Single story building		
O Aremai Shelter Clinic	25 Shelter Church Road, Beaufort	Single story building		
1 Animal Shelter Dog Building	25 Shelter Church Road, Beaufort	Single story building		
2 Saler/Tire Storage Building	108 Shankin Road	P)		
3 Barker Field	70 Baygal Road, HHI	Bell Fields, concession stands, restrooms	Restroom celling/water damage Fence Damage	4 stamps needs to be removed
4 Berrel Landing	Near McGarvey's Corner	Rurel and Critical Lands		
5 Sasil Green Complex	1500 Rodgers Street	Sell Fields, restrooms, concession stand	Shingles/tar paper missing from dugouts	
S Battery Creek High School Pool	One Blue Dolphin Drive, Beaufort	pool		
7 Seaufort County Gov'l Center South	539 William Hilton Parkway			
5 Beaufort High School Pool	84 See Island Parkway, Beauton	pod		
D Seaufort Library	311 Scot Street, Beauton	Multi-atory bidg.		
O SeaufortTermis Courts	1105 Staden Street	Termia Courts, restrooms	tennis nets are down	
1 BIV #5-Traffic Eng./Rec. Mgmt.	113 Industrial Village Road, Beautort	2 story bldg./slab on grade		
2 SIV 8-Engineering	104 Beaufort Industrial Road	single story bldg., slab on grada		
3 STV SI-Finance, Purchasing, Risk Mgmt.	106 Beaufort Industrial Road	single story bldg., slab on grade		
4 SIV I-Staff sity_ Clemaon Extension	102 Burton Hill Road, Beautori	single story bldg., sisb on grade		
25 SRV N/-Voters Registration	15 John Galt Road, Beautori	Single story building		

Beaufort County Facility Management Facility Inventory

Updated 1/20/2017

Facility	Location	Description	Damage to Building	Damage to Grounds
25 Sluffon EMS	2 Bridge Street, Buffon	M		8.
27 Sluffon Fuel Site	25 Berton Field Road, Bufflon	Attendent's Office, canopy		
28 Slufflon Cym	61 Ulmer Road, Bluffion	()	Tree on edge of roof, tree removed	2 stance needs to be removed
25 Bluffon Library	120 Palmetto Way, Slutton		2 metal sun shutters tom off by wind; Sun shade on left side fallen, ceiling tiles wet, tree on fence	
30 Bluffton Media	61 Ulmer Road, Sluffon	18 V	Fence Damage	
31 Bluffon Pool	55 Prichard Farm Road, Buffon	(
32 Skuffon Public Works	9 Benton Field Road, Bluffon	0	Tree on fence - removed, fence damaged	
33 Suffion Pump House	Ulmer Road	2		
34 Bluffon Storage Building	Ulmer Road			
35 Bob Jones Field	2712 Jones Avenue	dail Fields, concession stands, restrooms		
36 Booker T. Weshington Center	132 Booker T. Washington Circle	Single story bidg , baskethall court, playground		
37 Brickyard Creek Landing	275 Brickyard Pt. Road	Boat Landing		
30 Statol Skale Park	4 Helmaway, HHII	Skate Park		Bristol Skate Park Irees down, sturnog
35 Broad River Boat Landing	1050 Robert Smalls Parkway	Boat Landing		
40 Broad River Pier	1000Robert Smalls Parkway			
41 Broad River Restrooms	1050 Robert Smalls Parkway	Restrooms at pier	,	
42 BROC-Beautort Recovery Operation Cents	r Hampton, SC			
43 Broomheld Community Center	200 Brickyard Point Road, Seaufort	Single story bidg., ball fields, dugout	Front door broken/window pane broken	
44 Bruce Edgerly Field	219 16th Street, Port Royal	Bell Fields, restrooms		Stump and utility pole needs removing
45 Buckingham Boat Landing	55 Fording Island Road Est.	Sout Landing		Great Scatt
45 Buckwalter Park	905 Buckwater Parkway	Restroom, concessions		Buckwater Soccer Field debts
47 Buchwalter Pierkway	Buckester Parkway	15 miles of parkway		Trees down in the median
48 Buckwalter Rec Center	905 Buckwatter Parkway	p		
49 Buddy Lubkin/Zoo Von Harten Landing	40 Station Creek Road	Bost Landing/foet system/House		
50 Burton Wells Complex	1 Middleton Recreation Drive	Bell Fields, concession, restrooms, building		

Beaufort County Facility Management Facility Inventory Updated 1/20/2017

				1	
	Facility	Location	Description	Damage to Building	Damage to Grounds
	1 Burton Wells Lake	SO Burton Wells Road	kayak pond,	Palm tree leaning against restroom roof Fence damage	Pine trees resids to be removed and stumps.
50		85 Burton Wells Road	Ball Fields, concession stands, restrooms		
50	Burton Wells Park Restroom, press box, 3 concessions	1 Middleton Recreation Drive			
- 5	4 Butchers Island Landing	10 Butch's Road	Sout Landing		Butches Island debris
- 52	S.C.C. Heigh, Jr. Bost Landing	1640 Fording Island Road Ext.	Sout Landing/pier/float system	3	
- 50	5 Camp St. Mary's	119 Camp St. Mary's Road	4 structures	34	Pine trees down, sturnes and debre
5	7 Chaplin Park	11 Castnet, Hillon Head Island, SC	4 buildings and ball field		Debris
88	8 Coffin Point Drop Off Center	10 Cee Cee Road	Single story building		
5	Coosee Community Center	140 Cooxee River Drive	Single story bldg., playground		
- EX	Coroners Office	1804 Old Shall Road, Port Royal	aingle atory	Tree limb damaged a down spout on building	
6	Courthouse	102 Ribaut Road, Beaufort	Multi-story bldg		
6	Coursen-Tate Park	10 Springfield Rd, Seaufort, SC 29907	1000	Fence damage	Tree and Stump needs to be removed
6	3 Cross Island Bost Landing	68 Helmaman Way	Bost Landing/pier/ float system	1000	Debris needs to be removed:
6	4 Crossings Park	4 Haig Point Court, HHI	Ball Fields, concession, restrooms	Fence Damage	Pine bees, debris and stumps needs to be removed
65	S Crystel Lake	124 Lady's Island Drive, LI 29907	Passive Park, building	×-	
100	S Cuffy Drop Off Center	152 Cuffy Road	Single story building		
6	7 Date Community Center	15 Community Center Road	Single story bidg., ball fields, restrooms, ball court		
62	8 Daufuskie Island Boat Landing	13 Heig Point	Boat Landing/float system		
đ	Deutuskie Island Restrooms	New River			4
70	Deutuskie Island Store	New River			
7	Del Webb Fire Station	25 William Pope Drive, Hillon Head			
7.	2 Detention Center	106 Ribeut Road, Beautot	Multi-story bldg		
73	3 DNA Lab Shariffs Office.	111 Industrial Village Road	Offices		
74	4 DSN Broad River Residence	429 Broad River Drive, Seaufort	single story residence		
75	5 DSN Chice	3 Chlor's Way	single story residence		

Beaufort County Facility Management

Facility inventory Updated 1/20/2017

	Facility	Location	Description	Damage to Building	Damage to Grounds
78 DSN O	earwater Admin Building	100 Clear Water Way			1-
77 DSN C4	earwater Main Building	100 Clear Water Way	DSN Office		
78 DSN Co	oftage Walk	18 Cottage Walk	DSN Residential house		
79 DSN Fr	sser Drivis	304 Finance Drive		Tree is leaning on fence, damaged	No.
80 DSN La	ikes Crossings	75 Lakes Crossing Styd., Bluffon			
en DSN Le	tle Capera	260 Little Caper's Road	single story residence		2
82 DSN OF	flox	1804 Old Shall Road, Port Royal	Single Story Building		2
83 DSN Pa	elmetto Ridge (property only)	3012 Palmetto Ridge Street, Beaufort	Property only		
84 DSN Pe	eyton	9 Payton's Way	single story residence	Tree on roof, removed, roof damage	Stumps need to be removed
85 DSN Pr	necreat	210 Pinecrest Circle, Bluffon, SC			
85 DSN po	etery Building	100 Clear Water Way			
87 Eddings	Point Boat Landing	163 Eddings Pt. Road	Scat Landing		
55 Edger C	Senn Boat Landing	305 Okatie Highway	Sout Landing float system		
80 Facilities	a Maintenance Office	142 Shankin Road, Beaufort	Single Story		Fac maintenance office tree leaning
90 Federal	Courthouse	1501 Bay Street, Seaufort	Multi-story bldg. Leased to St. Elena		
91 Fort Fre	mort	St. Helers Island			Debris reads to be removed, stumps.
50 Fuel Ma	anager's Office	Shankin Road			
93 Fuel 56	M	Shankin Road	4 pumpulcanopy		42
S4 Clates D	Orop Office Center	130 Castle Rock Road, Beaufort	Single story building		
95 Grays H	til Landing	395 Cartendon Road	Boat Landing/float system		
96 Ground	a Maintenance Office	136 Shankin Road, Beaufort	Single Story	Building flooded, water damage, tile damage	
ST HE TO	esk, Sr. Boat Landing	325 Sewtoll Creek Road	Boat Landing float system		
98 Health (Center	600 Wilmington Street, Beaufort			
90 Health (Center/DHEC	1407 King Street, Seautort			
100 HH later	nd Library	11 Beach City Road, Hillon Head			Stumps needs to be removed

Beaufort County Facility Management

Facility Inventory Updated 1/20/2017

_	167.5			-	
#	Facility	Location	Description	Damage to Building	Damage to Grounds
101	HH Aipot Hargara	120 Beach City Road, HHI			
102	Hrill Airport Terminal	120 Beach City Road, HHI		Roof soffitt section missing	
103	Hill Alport Tower	120 Beach City Road, HHI			
104	HHS Island Airport CFR	120 Beach City Road, HHI	1	7	
105	HH Island Government Center	539 William Hilton Parkway			Debris from entrance needs to be removed
106	Hilton Head Park	150 William Hilton Parkway, HHI	2 tennis courts, baskefoell court	Fence damage	Debris from basketbell court area needs to be removed.
107	Human Services Building	1905 Duke Street, Beaufort	Multi-story bidg.		
108	Ledy's Island Alport Hangers	41 Airport Circle		One foot damage from water intrusion/light vault water damage	3
109	Lady's Island Asport Terminal	41 Airport Circle		celling/water driage, extensive damage to building, runway lighting damage	
110	Law Enforcement Center/EOC	2001 Duke Street, Beaufort	Multi-story bldg.	Light pole damaged, back door closer damaged, fence damage.	
111	Lemon Island-Widgeon Point	Southern Beautort County	Rural and Critical Lands		
112	Lieroy Brown Center	41 Ball Park Road		Fence Damage	
113	Lind Brown Community Center	1001 Harner Street, Beaufort	Gym, pool	Gym has water on floor under a/c vent	
114	Lobecco Library	1862 Trask Parkway, Lobeco			Debris reeds to be removed.
115	Lobaco Drop Off Center	6 Keens Neck Road	Single story building		
118	M.C. Riley Park	185 Goethe Rd., Bluffon	Concession Stand, restroom, ball fields	Missing shingles	Debris and stumps
117	Magistrate/Sheriff Lobeco	1860 Trank Parkway			
118	Marine Rescue Squadron/Conservation	817 Paris Ave., Port Royal, SC		Missing shingles, ceiling leaks, soffit damage	24
119	Marshland Landing	97 Manihalned Road	Sout Landing float system		
120	McCarvey's Corner	2035 Clorie Highway	Property only		Trees down
121	Meta Field	1812 National Street	Ball Fields		
122	Mosquito Control	84 Shanklin Road, Beaufort	Single Story	Roof leaks	
123	Mosquito Control-Hanger	39 Airport Circle		Carrillever gate has salt water damage	
124	Mosquito Control Maint Shop	84 Shankin Road, Beauton		Roof leaks	
125	Mosquito Control Maint Shop	25 Arport Circle		water damage, extensive damage, Helo office one foot of water in building	

Beaufort County Facility Management Facility Inventory Updated 1/20/2017

$\overline{}$	r			4	T
	Facility	Location	Description	Damage to Building	Damage to Grounds
126	S Mosquito Control-Chemical Storage	84 Shanklin Road			
127	Motordia Maintenance Shop	144 Shanklin Road, Beautot	Single Story		
128	S Myrtle Park	4819 Stuffon Parkway, Stuffon	Multi-etory bidg.	Ceiling tile damage and exterior damage. Metal roof damage, ceiling tile water intrusion and wet carpet.	two atumps needs removing
129	Old House Creek Pier	50 Starling Point Drive	Pler		Old House Creek here down and debris
130	Oscar Frazier Park	77 Shultz Road, Bluffon, SC	Sall Fields, concession stand, restrooms		Trees, stumps and debris
131	Paige Point Boat Landing	99 Paige Point Landing Road	Sout Landing		h
132	PALS Office	1514 Richmond Avenue, Port Royal	Single story bidg /slab on grade	Tree on fence, fence is crushed.	
133	5 Partia Island Boat Landing	50 Marina Blvd.	Sout Landing-float system		
134	4 Platoi Range	130 Shankim Road, Beautort	3 4 4		
125	S Port Royal	50 Sanda Beach Road	Bost Landing/foet system		ĺ
138	Préchardville Drop Off Center	54 Oiblet Road	Single story building		
137	Public Works Building and Garage	120 Shankin Road, Beauton	Single Story	Building flooded, ceiling tile damage, floor tile damage, 7 offices	
138	Public Works Open Storage Building	120 Shankiin Road, Beaufort		Skylight on roof of building is missing, roof damage	
139	Records Management	2727 Depot Road			
140	Russ Point Bost Landing	15 Russ Pt. Landing Road	Sost Landing/fost system		
141	Serve Point Boat Landing	1009 Sama Pt. Landing Boat	Sout Landing/fost system		
142	Scott Community Center	242 Scott Hill Road, 52 Helena	Single story bidg, court, playground, balfields	Fence down. Tree on power box	Debris needs removing
143	5 Seaside Community Center	122 Seaside Road, St. Helana	Single story bidg, basketball court, playground		one has and stump reads removing
144	4 Senior Citizen's Center	1408 Paris Avenue, Port Royal		Debris on roof	
145	Senior Citizen's Center-Burton Wells	2 Middleton Recreation Drive	Single story building		
146	Shanklin Drop Off Center	50 Shanklin Road Seaufort			
147	7 Shanklin Drop Off Center (old)	132 Shankim Road, Beautori	Single story building (Closed)		
148	Sheldon Drop Off Center	206 Paige Point Road	Single story building		
140	Shell Point 800 Mgz Buildinghower	50 Cleveland Drive, Beaufort	Re-hab 2011		
150	Shell Point Elementary Field	Savannah Hey (802), Burton	Ball Fields, School lease		

Beaufort County Facility Management Facility Inventory Updated 1/20/2017

-		Opusica newzon			
***	Facility	Location	Description	Damage to Building	Damage to Grounds
151	Shell Point Park	381 Broad Rive Drive	2 tennis courts, ball fields, restrocins		Pine tree leaning in entrance to park
152	Shell Point Property	686 Parris Island Gateway	Parcel of property		and design and a second second
153	Shell Point Repeaterflower Building	19 Cedar Wood Street, Beautort			
154	Sheriff's Asrex	2727 Depot Road			
155	Sheriffa Cemp	113 Chowan Creek Bluff, Seaufort	One single story building		Debris outside of fence needs removing, stumps
158	Sheriffs Gyrr.	2727 Depot Road			
167	Sheriff's Impound lot	134 Shenklin Road			
158	Sheriffs Office Arrest	1925 Duke Street, Sesufort	Single story building-lessed building	Trees down, building damaged, fence damage	<
150	Sheriff's Office Help Hanger	237 See Island Parkway, Li		Missing metal wall panels damaged	
160	Sheriff's Office Spec Ope	1021 Ckatte Highway	offices		
101	Sheriff's Storage	2727 Depot Road			
162	Simmonaville Drop Off Center	104 Simmonaville Road			
163	Southede Tennis Courts	1407 Beltery Creek Road	Termis Courts, restrooms	Back board on tennis court leaning, fence damage, light poles are leaning	Debris needs removing, been and stumps
164	Spanish Moss Trail	Between Roseada/Hwy 280	1.5 miles	Numerous washouts	8
165	St. Helena Drop Off Center	539 See Island Play, Beauton	Single alory building		Debris at entrance needs removing
166	St. Helene Library	6355 Jonathan Francis Sr. Road, St. Halens		Door to dumpster indesure is damaged	Debris needs removing
167	Station Creek House	36 Station Creek Drive		Roof damage, shingles missing	Station Creek debris
168	Steel Bridge Landing	993 Charleston Hwy	Soat Landing/foet system	N E S	
169	Storm Water Building	120 Shankim Road, Beaufort	Single Story Building		
170	Storm Water Building #2	106 Shanklin Road	Offices (old Coroner's Office)		
171	Sugar Hill Landing	40 Sugar Hill Landing Road	Boat Landing		Debris reads removing
172	United Way Building				
173	Wellace Landing	245 Sam Doyle Drive	Scat Landing		
174	Warehouse	2727 Depot Road	Old Record's Management Building Storage		
175	Waterslide Storage	1678 Sea Island Plovy., St. Helena	Property only		

Beaufort County Facility Management

Facility Inventory Updated 1/20/2017

_		A CONTRACTOR OF THE PROPERTY O			
	Facility	Location	Description	Damage to Building	Damage to Grounds
17	5 Wesley Felix Park - St. Helena Park	185 Ball Park Road, St. Heliena Ix.	Sall Fields, restrooms, concession stand	Fence damage	Field 1 debris needs removing
17	7 White Hall Landing	33 Sea Island Parkway	Boat Landing/float system		
17	8 Wimbee Landing	550 Wimbee Landing Road	Scal Landing/pier		

Public Assistance (PA) Projects

- The following list of projects has been submitted to FEMA for consideration under PA during our "kick off" meeting 11/10/16:
- Debris Removal \$26.4 million
 - Paid out \$3,985,537
- Emergency Response \$6 million
- Facility damage
 - Boat ramp damage
 - Recreational Facilities
- Road damage



Significant PA projects

- Lady's Island Airport Terminal, Hangers, and Airfield - \$ 200,000 (does not include structural cleaning to hangers, Mosq. Control, Sheriff's Helo hanger damages)
- Central Drive causeway \$1.33 million
- C.C. Haigh Boat Landing \$135,000
- Flyover approach embankment erosion & Spanish Moss Trial causeway erosion -\$550,000



Significant PA projects

- Central Drive Repairs awarded on Nov. 22, 2016 to Andrews Engineering, J.H. Heirs, and O'Quinn Marine team. Completion by May 21, 2017
- Boat Ramp Repair RFP due Feb. 7, 2017

Total to date: \$35.7 million

25% = \$8.9 million

Paid to date = \$6.8 million

Encumbered: \$28.9 million



County Operations

- The following departments and agencies with recovery functions have reported "normal operations"
- Animal Services
- Mortuary Services
- Schools
- EMS
- PALS (although they continue to assist HSA)
- Utilities
- Planning and Zoning



County Operations

- The following departments and agencies with recovery functions are still managing Hurricane Recovery:
- Public Works
- Stormwater
- Facilities Management
- Engineering
- Building Inspection
- Assessor's Office
- Legal / Finance / Admin.
- Communications



Public Information

 Website has the most current staff reports and data

www.beaufortcountydisasterrecovery.net

 Staff continue to update WebEOC, an internal program, on status, activity, needs, and damages. This will serve as documentation to FEMA for the storm event



+ Individual Assistance (IA)

- FEMA's status:
 - Disaster Recovery Centers (DRC) now closed
 - ■Disaster Survivor Assistance (DSA) teams have ended operations
 - Deadline to register for IA has passed
- Citizens with registered cases can get updates on their cases by calling 1-800-621-3362 or go to www.disasterassistance.gov

+ "Long Term Recovery Team"

- Beaufort County Human Services Alliance (HSA) has partnered with United Way and numerous other NGOs to establish a long term recovery team within the framework of "Volunteers in Action during a Disaster" (VoAD).
- Citizens can call 843-524-HELP or 211 to seek assistance.
- Long term case management is a growing need. HSA is working to define a process to work with outside agencies to hand off cases when needed. SCEMD has hired an outside case management firm to assist if needed.

+ Human Services Alliance

- HSA, PALS, and United Way worked together to coordinate a donation drive for food, clothes, money, Christmas gifts. We received:
 - 10 bags of clothes
 - 2 bags of new toys
- Donations benefitted Bluffton Self Help and HELP of Beaufort
- Volunteer groups and those offering free or discounted services should call United Way of the Lowcountry to register their resources.

+ Volunteer groups and agencies with significant contributions

- United Way of the Lowcountry
- Beaufort County CERT
- Samaritan's Purse / Lowcountry Community Church
- Hilton Head Island Rotary Club
- Holy Family Catholic Church
- Praise Assembly
- Others

+ Human Service Alliance Stats

- Volunteers (Number of People): 914
- Time Dedicated to Hurricane Recovery Efforts (hours served): 12,250
- Case Load: 1,320
- Beaufort County Disaster Relief Fund:
 - Funds to date: \$36,768.25

+ Summary of HSA needs

United Way of the Lowcountry Disaster Recovery – Community Needs 12/30/2016



Referrals	1225		Number of unique callers		1011
Short-term housing	Tree removal from house	Utility	Emergency MRE's	Prescriptions	1 – appliances 1 – Painting
81	60	159	11	9	1 – load of fill dirt 9 – Thanksgiving 91 - Christmas 1 – Chemo
Long term housing	Tree leaning	Rental	Hot meals	Transportation	1 – House Fire 2 – Car payments
45	61	114	32	13	4 – Other County 12 – DRC's 2 – Moving a trailer
Storage Needs	Debris removal from yard	Clothing	Food Pantries	Gas	1 – set up costs for mobile home
12	96	42	196	10	
Movers	Home repair needs	Diapers/baby needs		Employment	
4	123	8		17	
	Water testing				
98	4				
1					128

+ Ongoing Needs

- Home Repair
 - Hilton Head Island, pockets of Bluffton, and isolated cases in Jasper County
 - To volunteer or donate, contact The Deep Well Project at 843-785-2849.
- Financial Need
 - Related to past due utility bills and rent; loss of employment/wages; home repairs; and insurance deductibles
 - To donate, contact United Way of the Lowcountry at 843-982-3040 or Community Foundation of the Lowcountry at (843) 681-9100.



Memorandum

DATE: January 20, 2017

TO: County Council

FROM: Gary Kubic, County Administrator **gary Kubic**

SUBJ: County Administrator's Progress Report

The following is a summary of activities that took place Monday, January 9, 2017 to Friday, January 20, 2017:

January 9, 2017

- Employee New Hire Orientation
- Richard Gough, President, Technical College of the Lowcountry (TCL) and Mary Lee Carns, Executive Director for Institutional Advancement re: Funding Strategies for Capital Projects
- Councilman Gerald Stewart, Joshua Gruber, Maria Walls, Jim Beckert and David Cadd re: Manufacturing / Business Property Tax Accounts / South Carolina Department of Revenue
- Finance Committee
- County Council Caucus
- County Council

January 10, 2017

- Dick Stewart and Jeff Grout re: Waddell Mariculture Center
- Joshua Gruber, Thomas Keaveny, David Thomas, Cathy Parsons, Kyle Jackson, Suzanne Gregory, and Chanel Lewis re: FY 2018 Workers Compensation Review
- Yemassee Town Council Meeting re: Yemassee Train Station Renovations

January 11, 2017

- Eric Larson re: Stormwater Issues
- Joshua Gruber and Chief Deputy Mike Hatfield re: Personnel Issue
- Joshua Gruber, Philip Foot, Mark Roseneau, Tony Criscitiello, Detention Center Staff Lt. Quandara Grant, Castran Aiken, Eddie Aiken and Norman McCown re: Detention Center Needs Assessment

- Joshua Gruber, Allison Coppage, Suzanne Gregory, Bud Boyne, Mark Roseneau and Carizma Brown re: Implementation of Anti-Smoking Ordinance
- Joshua Gruber, Robert McFee and Andrea Atherton re: Myrtle Park Spec Building

January 12, 2016

• Joshua Gruber, Monica Spells, Tony Criscitiello, Scott Grooms, Ron Lewis, and Robert Gecy re: Daufuskie Island Tour

January 13, 2017

- Joshua Gruber, Monica Spells, Eric Larson, Philip Foot, Alicia Holland, Robert McFee, Colin Kinton and Suzanne Gregory re: Development of Personnel Review System
- Joshua Gruber, Monica Spells, Haig Point Representatives Doug Egly, Steve Hill, Wanda Barquero and Richard Inglis re: Bluffton Oyster Factory Park Landing / Daufuskie Island Public Ferry / Conference Call

January 16, 2017

• Martin Luther King, Jr. Day Observance

January 17, 2017

- Joshua Gruber, Tony Criscitiello, Sabrena Graham, Executive Director, LCOG and Rose Dobson-Elliott, Hampton County Administrator re: Yemassee Train Station Grant
- Jasper County Airport FAA Expansion Groundbreaking
- Natural Resources Committee
- Public Facilities Committee

January 18, 2017

- Agenda Review with Chairman and Executive Staff re: County Council Agenda for January 23, 2017 Council Meeting
- Joshua Gruber and Eric Larson re: Daufuskie Hurricane Debris Removal: Labor and Equipment
- Joshua Gruber, Monica Spells, James Johnson, Daniel Morgan, Shakeeya Polite, Consultants Stacy Roland, NWN IT Solutions, Greenville, SC and Travis Hall, Arrow Systems Integration, Charlotte, NC re: Microsoft & Information Technology (IT) Domain Access Security Priorities
- Joshua Gruber, Attorneys Thomas Mikell, Scott Graber and Harris Pillow Representative Patrick Harris re: Harris Pillow Property

COUNTY COUNCIL January 20, 2017 Page 3

January 19, 2017

• Lyle Sumek Phone Interview re: County Council Annual Strategic Session Interview, February 10 -11, 2017

January 20, 2017

• Councilman Tabor Vaux, Joshua Gruber and Tom Keaveny re: Hilton Head National Development Agreement Subcommittee



Memorandum

DATE: January 20, 2017

TO: County Council

FROM: Joshua A. Gruber, Deputy County Administrator

SUBJECT: Deputy County Administrator's Progress Report

The following is a summary of activities that took place Monday, January 9, 2017 through January 20, 2017:

January 9, 2017 (Monday):

- J.L. Goodwin re: Yemassee Train Station Grant
- Councilman Jerry Stewart, Gary Kubic, Maria Walls, Jim Beckert and David Cadd re: Manufacturing / Business Property Tax Accounts / South Carolina Department of Revenue
- Finance Committee
- County Council Caucus
- County Council

January 10, 2017 (Tuesday):

- Frank Emminger re: Seabrook Subdivision
- Phil Foot, Donna Ownby, Hampton Lake Association Representatives Fred Chitty, Bryan Rhame and Ernie Lindblad re: Pritchardville EMS Expansion / Future EMS Service Location on Hampton Parkway
- Mary Ellen Keough re: FOIA Response
- Suzanne Gregory re: Personnel Issues
- Gary Kubic, Tom Keaveny, David Thomas, Cathy Parsons, Kyle Jackson, Suzanne Gregory and Chanel Lewis re: FY 2018 Workers Compensation Review

January 11, 2017 (Wednesday):

• Councilman Jerry Stewart, Judge Lawrence McElynn, Stephanie Garst and Alicia Holland re: Budgetary Outlook

- Gary Kubic and Chief Michael Hatfield re: Personnel Issue
- Gary Kubic, Phil Foot, Mark Roseneau, Tony Criscitiello, Detention Center Staff Lt.
 Quandara Grant, Castran Aiken, Eddie Aiken and Norman McCowan re: Detention
 Center Needs Assessment
- Megan Schiller, WJCL Reporter re: New Location for Animal Shelter Interview
- Gary Kubic, Allison Coppage, Suzanne Gregory, Bud Boyne, Mark Roseneau and Carizma Brown re: Implementation of Anti-Smoking Ordinance
- Gary Kubic, Robert McFee and Andrea Atherton re: Myrtle Park Spec Building

January 12, 2017 (Thursday):

• Gary Kubic, Monica Spells, Tony Criscitiello, Scott Grooms, Rob Lewis and Robert Gecy re: Daufuskie Island Tour

January 13, 2017 (Friday):

- Maria Walls and Kim Chesney re: Homeowner Association Dues Liability
- Steve Richards, et al. re: Leroy Browne Building Proposal
- Gary Kubic, Monica Spells, Eric Larson, Phil Foot, Alicia Holland, Robert McFee, Colin Kinton and Suzanne Gregory re: Development of Personnel Review System
- Gary Kubic, Monica Spells, Haig Point Representatives Doug Egly, Steve Hill, Wanda Barquero and Richard Inglis re: Bluffton Oyster Factory Park Landing / Daufuskie Island Public Ferry / Conference Call

January 16, 2017 (Monday):

• Martin Luther King, Jr. Day Observance

January 17, 2017 (Tuesday):

- Gary Kubic, Tony Criscitiello, Sabrena Graham, Executive Director, LCOG and Rose Dobson-Elliott, Hampton County Administrator re: Yemassee Train Station Grant
- Jasper County Airport FAA Expansion Groundbreaking
- Natural Resources Committee
- Tom Keaveny, Tony Criscitiello, David Wilhelm, Hillary Austin, Eric Larson and Colin Kinton re: Mobilite Proposed Plan
- Public Facilities Committee

January 18, 2017 (Wednesday):

- Steve Hill, Daufuskie Island Council re: Daufuskie Island Ferry
- Agenda Review with Chairman and Executive Staff re: County Council Agenda for January 23, 2017 Council Meeting

- Gary Kubic and Eric Larson re: Daufuskie Hurricane Debris Removal; Labor and Equipment
- Gary Kubic, Monica Spells, James Johnson, Daniel Morgan, Shakeeya Polite, Consultants Stacy Roland, NWN IT Solutions, Greenville, SC and Travis Hall, Arrow Systems Integration, Charlotte, NC re: Microsoft & Information Technology (IT) Domain Access Security Priorities
- Gary Kubic, Attorneys Thomas Mikell, Scott Graber and Harris Pillow Representative Patrick Harris re: Harris Pillow Property
- Suzanne Gregory re: Personnel Issues

January 19, 2017 (Thursday):

 South Carolina City and County Management Association Winter Conference, Florence, SC

January 20, 2017 (Friday):

- South Carolina City and County Management Association Winter Conference, Florence, SC
- Councilman Tabor Vaux, Gary Kubic and Tom Keaveny re: Hilton Head National Development Agreement Subcommittee